





European Maritime Safety Agency Work Programme 2014



Table of Contents

FOREWORD ACKNOWLEDGEMENTS ABOUT THIS WORK PROGRAMME	6 8 9
SECTION 1: MANAGEMENT PLAN	11
CHAPTER 1: EUROPEAN MARITIME SAFETY AGENCY 1.1 MISSION, ORIGIN AND TASKS OF THE AGENCY 1.2 MAIN ACHIEVEMENTS IN 2013 AND WORK IN PROGRESS 1.3 GENERAL OVERVIEW OF PRIORITIES FOR 2014 1.4 OPERATIONAL TASKS OF EMSA IN 2014	13 14 16 21 23
CHAPTER 2: VISITS AND INSPECTIONS TO MONITOR THE IMPLEMENTATION OF EU LEGISLATION INTRODUCTION 2.1 CLASSIFICATION SOCIETIES 2.2 SYSTEMS FOR MARITIME EDUCATION, TRAINING AND CERTIFICATION OF SEAFARERS 2.3 MONITORING THE IMPLEMENTATION OF THE PORT STATE CONTROL DIRECTIVE IN MEMBER STATES AND EFTA/EEA STATES 2.4 MARITIME SECURITY 2.5 MONITORING OF THE IMPLEMENTATION OF OTHER EU MARITIME TRANSPORT LEGISLATION 2.6 HORIZONTAL ANALYSIS OF VISIT AND INSPECTION REPORTS	25 26 26 27 29 29 30 31
CHAPTER 3: PROVIDING MEMBER STATES AND THE EUROPEAN COMMISSION WITH TECHNICAL ASSISTANCE AND FACILITATING TECHNICAL COOPERATION BETWEEN MEMBER STATEMARITIME AUTHORITIES AND WITH THE EUROPEAN COMMISSION INTRODUCTION 3.1 PORT STATE CONTROL 3.2 ACCIDENT INVESTIGATION 3.3 CLASSIFICATION SOCIETIES 3.4 STCW AND THE SOCIAL DIMENSION 3.5 SHIP SAFETY STANDARDS AND MARINE EQUIPMENT 3.6 EQUASIS, STATISTICS AND MARITIME INFORMATION 3.7 PREVENTION OF POLLUTION BY SHIPS 3.8 LIABILITY AND COMPENSATION 3.9 TRAINING AND COOPERATION	
CHAPTER 4: VESSEL TRAFFIC AND MARITIME MONITORING SERVICES INTRODUCTION 4.1 SUPPORTING MARITIME SAFETY 4.2 MEASURES AGAINST PIRACY AND INTENTIONAL UNLAWFUL ACTS 4.3 SUPPORTING THE INTERNAL MARKET AND THE EFFICIENCY OF MARITIME TRAFFIC AND TRANSPORT 4.4 COOPERATION WITH THIRD COUNTRIES 4.5 ENSURING PERFORMANCE	49 50 50 57 59 62 63
CHAPTER 5: POLLUTION PREPAREDNESS, DETECTION AND RESPONSE INTRODUCTION 5.1 EMSA OIL SPILL RESPONSE CAPABILITIES 5.2 CLEANSEANET: EU SATELLITE OIL SPILL MONITORING SERVICE AND ILLEGAL DISCHARGES	67 68 70

Work Programme 2014

5.3 COOPERATION, COORDINATION AND INFORMATION RELATING TO POLLUTION PREPAREDNESS AND RESPONSE	78
5.4 DISPERSANT USE EVALUATION TOOL	81
5.5 ASSISTANCE TO THIRD COUNTRIES SHARING A REGIONAL SEA BASIN WITH THE IN CASE OF MARINE POLLUTION CAUSED BY SHIPS OR BY OIL AND GAS INSTALLATION.	
CHAPTER 6: THE AGENCY'S ADMINISTRATIVE STRUCTURE AND ITS HORIZONTAL TASKS 6.1 MANAGEMENT TEAM	83 84
6.2 INTERNAL CONTROL SYSTEM	85
6.3 HUMAN RESOURCES	86
6.4 LEGAL AND FINANCIAL AFFAIRS, FACILITIES AND LOGISTICS	86
6.5 OPERATIONS SUPPORT (ICT)	87
6.6 COMMUNICATION, PROTOCOL AND EVENTS SUPPORT	88
6.7 COOPERATION WITH OTHER AGENCIES AND BODIES	89
SECTION 2: ACTIVITY PLAN	93
2.1 EU VESSEL TRAFFIC MONITORING* 2.2 EU LRIT COOPERATIVE DATA CENTRE AND LRIT IDE	95 97
2.3 THETIS	98
2.4 MARITIME SUPPORT SERVICES	99
3.1 CLASSIFICATION SOCIETIES	100
3.2 STCW	101
3.3 IMPLEMENTATION OF PSC DIRECTIVE	102
3.4 MARITIME SECURITY	103
3.5 MONITORING IMPLEMENTATION OF EU MARITIME LEGISLATION	104
3.6 HORIZONTAL ANALYSIS & RESEARCH	105
4.1 PORT STATE CONTROL 4.2 ACCIDENT INVESTIGATION	106 107
4.3 TECHNICAL ASSISTANCE (TRAINING AND COOPERATION)*	107
4.4 MARINE EQUIPMENT AND SHIP SAFETY STANDARDS	109
4.5 MARITIME INFORMATION, EQUASIS AND STATISTICS	110
4.6 PREVENTION OF POLLUTION BY SHIPS	111
4.7 LIABILITY AND COMPENSATION	113
4.8 SAFEMED III	114
5.1 NETWORK OF STAND-BY OIL SPILL RESPONSE VESSELS	115
5.2 CLEANSEANET AND ILLEGAL DISCHARGES5.3 COOPERATION, COORDINATION AND INFORMATION RELATING TO POLLUTION	116
PREPAREDNESS AND RESPONSE	117
6.1, 6.2, 6.3 AND 6.4 OVERHEAD/HORIZONTAL TASKS	118
6.5 EXTERNAL COMMUNICATION, PROTOCOL AND EVENTS SUPPORT	119
ANNEXES	121
ANNEX A: ACTIVITY BASED BUDGETING OVERVIEWS	122 124
ANNEX B: BUDGET 2014 ANNEX C: INDICATIVE PROCUREMENT PLAN FOR OPERATIONAL ACTIVITIES	124
ANNEX D: ESTABLISHMENT PLAN 2014	120
ANNEX E: ORGANISATION CHART	128



FOREWORD

FRANS VAN ROMPUY, CHAIRMAN OF THE ADMINISTRATIVE BOARD

It is interesting for the reader of this Work Programme 2014 to be aware of a number of recent developments, before delving into the substance of the programme. Those developments relate directly to the mandate that EMSA is entrusted with and the means that are at the Agency's disposal for executing its tasks.

Firstly, may I recall Regulation (EU) No 100/2013 of the European Parliament and of the Council of 15 January 2013 that effectively came into force in March 2013.

Work Programme 2014 is the first annual programme drawn up in accordance with the new legal basis for the tasks of the Agency, following amendment by the above regulation. An important novelty, in that perspective, is the introduction by the amending regulation of the concept of "ancillary tasks", alongside "core tasks". This novelty enhances the possibilities for both the Commission and the Member States to take full advantage of the well-established and recognised expertise and tools that EMSA has. Activities that fall under this new category are highlighted accordingly in the present document.

Another new element in place is the updated 5-year Strategy as approved by the Administrative Board at its recent November 2013 session. It lays down the medium term objectives to be met. The Work Programme 2014 reflects those revised objectives, e.g. in the risk-based prioritisation across the inspection programme to support the monitoring of EU Recognised Organisations, as an example among many others.

Back in July 2012 a Common Approach on decentralised agencies was endorsed at EU policy level. On 10 July 2013 the EU Commission published a Communication to the European Parliament and the Council setting out the programme of staffing and subsidy levels for each decentralised agency under the new multiannual financial framework (MFF) 2014-2020. EMSA, as from 2014, has to comply with that programme as a "new tasks" agency. This Work Programme 2014 applies the staff reductions and budgetary constraints called for in the Communication.

Worth mentioning finally, as a novelty, is the planning process for the elaboration of the Work Programme 2014 that was applied for the first time. Already in November 2012 a discussion was held in the Administrative Board on the basis of a first outline. The discussion was continued during the March and June 2013 meetings and in November 2013 the final draft was submitted for final discussion and adoption. This new planning scheme enhanced the involvement of the Board compared to what was previously possible.

Overall, it is appropriate to state that Work Programme 2014 is again both very extensive and ambitious. It is therefore a genuine challenge for the whole of the EMSA staff. Meeting the objectives of the programme will be very demanding. Furthermore, from 1 January 2014, in accordance with the new Staff Regulations, the weekly working hours went up to 40 from 37.5 without additional financial compensation. I am very confident though that all EMSA staff members will do their utmost and that Work Programme 2014 will be executed successfully.

As Chairman I experienced a very intensive and constructive involvement from the Administrative Board for the development of Work Programme 2014. I would like to extend my sincere appreciation to all its Members. I am in particular grateful for being able to count upon the always very well-considered advice and support of Achim Wehrmann as Vice Chairman.

All the EMSA staff members involved in the elaboration of Work Programme 2014 have contributed in an excellent manner under the auspices of Markku Mylly, the Executive Director of the Agency. I am most grateful indeed for this effort.

The reader of the EMSA 2014 Work Programme will find it to be most interesting, not least in the context of the resource reductions and budgetary constraints that the Agency has to accommodate effectively as of 2014.

Frans Van Rompuy
Chairman of the Administrative Board



ACKNOWLEDGEMENTS

MARKKU MYLLY, EXECUTIVE DIRECTOR

The general framework for EMSA for 2014 is established by the Agency's revised Founding Regulation, which came into force early 2013, and the budgetary constraints that apply for 2014.

As is common in life, the optimism and ambitions of the aspirational act, which entrusts more to this specific Agency because it has proven its worth so far, have to be adapted and in this case scaled down to match the hard realities of the resources made available.

Thus, the overall priority in 2014 will be to ensure the core tasks of the Agency. Through sound prioritisation and by capitalising on synergies within the Agency, as well as the increased working hours in 2014, EMSA will maintain the level of services to Member States and the Commission notwithstanding the staff cuts and new tasks.

In cooperation with our stakeholders across the range of maritime safety interests in Europe and beyond - from Member State administrations to industry to European and international institutions - we at EMSA will work as hard as ever to promote a safe, clean and economically viable maritime sector in the EU.

Markku Mylly
Executive Director

ABOUT THIS WORK PROGRAMME

Structure and status of the Work Programme

This Work Programme is the outcome of a planning process that began in November 2012, with a discussion on a first outline, continued in 2013, with an indicative Preliminary Work Programme, submitted for discussion and adoption by the EMSA Administrative Board in March 2013. The present document takes into account relevant developments during the course of the year, as projects advance and issues emerge, as well as the comments of the Board on the preliminary document provided during the March and June meetings, and the discussion preceding its adoption at the November meeting.

The Management Plan presented in Section 1 is a full narrative account of the work planned for 2014.

Chapter 1 provides an overview of the Agency's mission, its main achievements in 2013 and the priorities and tasks for 2014. Chapters 2 to 5 focus in detail on the tasks of the Agency as outlined in the Founding Regulation: Visits and Inspections, carried out by the Agency on behalf of the Commission since its establishment (Chapter 2), Technical Assistance and support to the Commission and Member States, part of the core business of the Agency as from 2003 (Chapter 3), Operational Systems in the field of vessel traffic and maritime monitoring, originating from relevant EU legislation and international developments and assigned to the Agency in more recent years (Chapter 4), and Anti-Pollution Response Measures (Chapter 5).

Chapter 6 outlines the Agency's administrative structure and horizontal tasks.

The Activity Plan in Section 2 contains a series of tables. Each table covers a distinct activity and lists the planned input, objectives and outcome. Thus, for each activity, there is a clear outline of the expected output and the allocated financial and human resources. Performance indicators and annual targets are also set for all external products and services provided by the Agency. The establishment plan execution rate (recruitment) and the budgetary execution have also been included as general performance indicators.

In line with Agency practice, the information in this Activity Plan 2014 will be reproduced in the activity section of the Annual Report 2014, alongside the actual input, output and performance results, to facilitate comparison between what was planned and what was achieved. It should be noted however that, for some of the outputs and indicators planned in this Work Programme, the Agency is not the only actor involved. The Commission often plays an essential role in the preparation or in the follow-up of these outputs, or both (for instance in the case of visits and inspections). As a consequence, there may be instances in which the planned target does not coincide with the final output, for reasons that are external to the Agency.

¹ Pilot projects, projects under development and internal activities are not included in this exercise.

Monitoring the execution of the Work Programme

The Agency is managed by its Executive Director, who is independent in the performance of his duties, without prejudice to the respective competencies of the Commission and the Administrative Board. The Administrative Board supervises the work undertaken by the Executive Director. The Administrative Board is made up of representatives of all EU Member States, Iceland and Norway (EFTA/EEA countries), four representatives from the Commission, and four non-voting representatives from different sectors of the maritime industry.

In 2014 the Administrative Board will focus on performance monitoring of the tasks carried out by the Agency in accordance with the EU legislation, the annual Work Programme and the updated 5-year Strategy, with a particular focus on ensuring the best possible use of the resources of the Agency. The Administrative Board will also focus on its enhanced role following the revision of the Founding Regulation and the new Financial Regulation. In particular, the Administrative Board will:

- Adopt the Agency's Work Programme, budget and establishment plan, within its competence in the framework of the budgetary procedure;
- Adopt the Multi Annual Staff Policy Plan, covering a three-year period, as requested by the Budgetary Authority;
- ▶ Adopt the Annual Report with details on achievement of objectives and performance output relating to the principles of cost-effectiveness, efficiency and sound financial management.




European Maritime Safety Agency Management Plan 2014



Chapter 1

The European Maritime Safety Agency





1.1 MISSION, ORIGIN AND TASKS OF THE AGENCY

Mission statement

The European Maritime Safety Agency has been established for the purpose of ensuring a high, uniform and effective level of maritime safety, maritime security, prevention of, and response to, pollution caused by ships as well as response to marine pollution caused by oil and gas installations.

Objectives

The Agency provides the Member States and the Commission with the technical and scientific assistance needed and with a high level of expertise, in order to help them:

- ▶ Apply EU legislation properly in the field of maritime safety and prevention of pollution by ships;
- Monitor its implementation;
- ▶ Evaluate the effectiveness of the measures in place.

The Agency also provides operational means, upon request, as well as technical and scientific assistance, to help Member States and the Commission respond to marine pollution by ships within the EU. With the revision of the Founding Regulation, a new objective related to the response to marine pollution caused by oil and gas installations has been introduced by the co-legislators.

Origin & Tasks

The idea of a European Maritime Safety Agency (EMSA) originated in the late 1990s along with a number of other important European maritime safety initiatives. EMSA was set up as the regulatory agency that would provide a major source of support to the Commission and the Member States in the field of maritime safety and prevention of pollution from ships. The Agency was established by Regulation (EC) No 1406/2002 and subsequent amendments have refined and enlarged its mandate.



EMSA contributes to an effective system for protecting EU coasts and waters from pollution at sea.

The last amendment² has further finetuned the Agency's mandate, enabling EMSA to better assist the Commission and the Member States in its core tasks and make broader use of its resources to help EU Member States respond to pollution caused by ships as well as response to marine pollution caused by oil and gas installations. Moreover, ancillary tasks have been introduced, with the possibility for the Agency to use its expertise and tools for other EU activities related to the Union maritime transport policy³.

The Agency's tasks are broadly divided into four key areas in line with its Founding Regulation and relevant EU legislation. Firstly, the Agency assists the Commission in monitoring the implementation of EU legislation relating, among others, to ship survey and certification, the certification of marine equipment, ship security, the training of seafarers and port State control.

Secondly, the Agency develops and operates maritime information capabilities at EU level. Significant examples are SafeSeaNet, the vessel traffic monitoring system to enable EU-wide tracking of vessels and their cargoes, and accidents and incidents; the EU LRIT Cooperative Data Centre, to ensure the identification and tracking of EU flagged ships worldwide; and THETIS, the information system to support the new port State control regime.

In parallel, marine pollution preparedness, detection and response capability is provided by EMSA to coastal States. This includes a European Network of Stand-by Oil Spill Response Vessels as well as a European satellite oil spill and vessel detection service (CleanSeaNet), contributing to an effective system for protecting EU coasts and waters from pollution at sea.

Finally, the Agency provides technical and scientific advice to the Commission in the field of maritime safety and prevention of pollution by ships in the continuous process of evaluating the effectiveness of the measures in place, and in the updating and development of new legislation. It also provides support to, and facilitates cooperation between, the Member States and disseminates information on best practice.

As a body of the European Union, the Agency sits at the heart of the EU maritime safety and pollution response network and collaborates with many industry stakeholders and public bodies, in close cooperation with the Commission and the Member States.

² Regulation (EU) No 100/2013.

³ Article 2a states: "Without prejudice to the core tasks [...] the Agency shall assist the Commission and the Member States, as appropriate, in the development and implementation of the Union activities [...] related to the Agency's objectives, in so far as the Agency has established and recognised expertise and tools. The ancillary tasks set out in this Article shall: (a) create substantiated added value; (b) avoid duplication of efforts; (c) be in the interest of the Union maritime transport policy; (d) not be detrimental to the Agency's core tasks; and (e) not infringe upon Member States' rights and obligations, in particular as flag States, port States and coastal States."

1.2 MAIN ACHIEVEMENTS IN 2013 AND WORK IN PROGRESS Visits and inspections

Visits and inspections were carried out as requested by the Commission to monitor the implementation of EU legislation in the fields of maritime safety, maritime security and the prevention of pollution by ships, and to improve the efficiency and effectiveness of the measures in place. Concerning maritime security, the Agency's mandate has been enlarged to include assistance in the inspection of port facilities; revised working arrangements were agreed with the Commission in October 2013 and technical assistance for the additional inspection tasks is expected to start in 2014. Moreover, a risk-based approach for inspections of Recognised Organisations is being developed in order to ensure better targeting and use of limited resources.

In 2013, 74 visits were carried out in different fields:

VISITS AND INSPECTIONS CARRIED OUT IN 2013	
Classification Societies	21
Training of Seafarers (STCW)	8
Maritime Security	25 ⁴
Port State Control	6
Vessel Traffic Monitoring and Information Systems	6
Marine Equipment	2
Registration of passengers	2
Accident Investigation	4

In line with the revision of the Founding Regulation, the Agency also established a function to analyse and assess several series of EMSA inspection reports, to assist the Commission in its consideration of the effectiveness of EU maritime legislation. In 2013 a final full Horizontal Analysis of the findings on inspections related to Directive 2008/106/EC on the minimum level of training for seafarers was completed.

Technical and scientific assistance

The Agency continued to provide assistance to Member States with regard to the implementation of the third maritime safety package through training and exchange of best practices. The Agency also assisted the Commission for the revision of the VTMIS Directive (Vessel Traffic Monitoring and Information Systems), the PSC Directive (Port State Control), the Flag State Directive and the Ship Recycling Regulation.

 $^{^4}$ Number of individual maritime security inspections, which were undertaken over 11 visits to Member States.



Port State Control is an effective means of verifying that a ship and its equipment comply with international regulations.

As requested by the Commission and the Member States, the Agency provided technical support for the implementation of the Reporting Formalities Directive (Directive 2010/65/EU), in particular for the development of Business Rules, data mapping of the formalities covered by the directive and guidelines for Single Windows. Moreover as a follow-up to the Commission delegation agreement with EMSA on the implementation of the actions "evolution of SafeSeaNet" of the Integrated Maritime Policy, the Agency took the necessary steps for the tasks described in the agreement.

In relation to the prevention of pollution from ships, the Agency continued to support the Commission and the Member States in various fields. A particular focus was air pollution, where legal and policy developments in the field of fuel requirements, in particular LNG, and greenhouse gas reductions from shipping gave rise to a number of tasks, including technical studies and numerous workshops.

Activities to strengthen Port State Control in cooperation with the Paris Memorandum of Understanding (Paris MoU) remained a priority. In addition to ensuring the management of THETIS, the Agency continued to support the implementation of the Inspection Regime at national level through an extensive e-learning system, training and the provision of a specific Helpdesk.

Work in the field of ship safety standards continued to provide solid technical input to the EU position at IMO level, in particular with regard to the ongoing debate on the damage stability of passenger vessels. Significant support was also provided to both the Commission and the Member States, in respect of initiatives to reinforce safety of passenger ships both at EU and international level. A new initiative was launched for a study to further investigate risk-based damage stability issues in order to inform the debate on the levels of safety that are appropriate for passenger ships.

Supporting stakeholders and experts

In order to foster efficiency gains training activities were finally grouped in one section, responsible for all trainings for Member States experts, candidate and potential candidate countries experts, Port State Control training and SAFEMED. A substantial number of training activities took place in 2013: a total of 35 different training sessions were organised, covering a range of topics from maritime legislation for newcomers to core skills for accident investigation courses. Among those, 16 were sessions for Member States for a total of 367 participants and seven were dedicated sessions for candidate and potential candidate countries for a total of 218 participants. The Agency started offering trainings within the framework of SAFEMED III and 7 sessions were organised for a total of 80 participants. The training programme for Port State Control Officers, which started in 2006, further evolved and was followed in 2013 by five dedicated training seminars for a total of 196 participants. These training sessions are intended to be for all European and Paris MoU Port State Control Officers. The separation applied previously between new entrants and experienced officers was abandoned to enhance flexibility when



A total of 35 different training sessions were held in 2013, covering everything from maritime legislation to accident investigation.

nominating participants. The objective remains to enhance the harmonisation and effectiveness of PSC inspections throughout the region, in particular in the context of the inspection regime (Directive 2009/16/EC on Port State Control).

MEETINGS ORGANISED BY EMSA IN 2013			
NUMBER:	ACTIVITY TYPE:	PARTICIPANTS/EXPERTS:	
35	Training Sessions	861	
50	Workshops and Working Groups	1244	
3	Meetings of the Administrative Board	180	

The Agency is recognised as a European platform for exchange of knowledge and best practices between maritime safety and pollution response experts from the Commission, EU Member States, EFTA/EEA Member States and candidate as well as potential candidate countries: 50 different workshops and working groups were organised with 1244 participants from all over Europe. These included several sessions for CleanSeaNet users, ongoing SafeSeaNet user workshops, EMCIP workshops and User Group meetings, THETIS User Group meetings, RoPax Stability Experts meetings, working groups comprising LRIT National Competent authorities and the annual meeting of the Consultative Technical Group for Marine Pollution Preparedness and Response. Moreover, in terms of Commission Implementing Regulation (EU) No 651/2011, EMSA assumed the Secretariat of the Permanent Cooperation Framework (PCF) for the Investigation of Accidents in the Maritime Transport Sector and hosted the PCF 3 meeting in July 2013.

Finally consultations with stakeholders took place with regard to the Agency's Action Plan for the response to marine pollution caused by oil and gas installations, and workshops were organised on sensitive issues such as the implementation of the revised Sulphur Directive, the scrubbing technology, the places of refuge and the revision of Directive 2002/59/EC establishing a vessel traffic monitoring and information system, in cooperation with the Commission.

Operational systems

The activities undertaken in the field of maritime information systems in 2013 provided a sound basis for further developments to be implemented during 2014. Functioning of state-of-the-art systems was ensured, together with the further development of the maritime information systems, like SafeSeaNet, THETIS, EU LRIT CDC, LRIT IDE, IMDatE and CleanSeaNet. Existing vessel traffic and satellite monitoring systems were reinforced and improved on a continuous basis, supplying quality services in a timely manner.

The central SafeSeaNet service functioned very well across the course of the year, and an increased quantity of information became available to Member States through the system, including data to and from the THETIS system. The quality of CleanSeaNet (CleanSeaNet second generation which is hosted and operated in-house), a near real time satellite-based oil spill and vessel detection

Exploring the benefits of combined expertise



EU Naval Force protects World Food Programme vessels off the coast of Somalia.



Frontex coordinates European border management.



The European Fisheries Control Agency oversees fisheries control and inspection activities in the Member States.

service, was further improved following feedback from coastal States. The EU LRIT Cooperative Data Centre (EU LRIT CDC) has fully met the IMO performance requirements, while the LRIT International Data Exchange (LRIT IDE) provided services to more than 60 LRIT Data Centres all over the world.

Cooperation continued with EU NAVFOR for the provision of an integrated maritime monitoring service to the European Naval Forces, fusing ship reporting information and anti-piracy information. A number of new functionalities were added to the service, as requested by EU NAVFOR.

A specific Service Level Agreement was signed with FRONTEX, following consultation with the Administrative Board, aiming at providing vessel monitoring services "budget neutral" for EMSA by using the Agency's expertise to support Frontex's maritime cross-border operations. The cooperation with the European Fisheries Control Agency EFCA was further enhanced, resulting in an operational ship tracking service to support three fishery control campaigns and in the provision of business continuity facilities.

The Agency offered its technical assistance in the ongoing debate on the Blue Belt concept; the Agency's contribution aims to provide relevant voyage-related information for selected vessels to EU customs authorities in order to further facilitate intra-EU maritime traffic. The Agency was actively involved in discussions within the Commission services and the customs authorities to further define requirements and legislative and non-legislative support measures for a future permanent service.

The set-up of IMDatE, the Integrated Maritime Data Environment, was tested and became operational in 2013. IMDatE does not replace any of EMSA's established applications, and existing users will continue to use the original systems developed for them, however it provides the missing capability to provide integrated data between the systems, which is requested by various EU regulations (Council LRIT Resolutions, Directive 2002/59/EC, as amended on Community vessel traffic monitoring and information system). The new functionalities provided by IMDatE target users who would benefit from being able to obtain an overall picture of maritime activity in their area of interest, combining information which would otherwise only be available through a range of different individual applications. This integrated data can be delivered via a user-friendly web interface or distributed automatically to authorised external systems according to individual user access rights.

EMSA continued to work with ESA on the establishment of a European space-based Satellite AIS (SAT-AIS) data service. The ESA-EMSA programme will contribute significantly to a mature operational use of SAT-AIS data by governmental users of the European Union. As a temporary solution, a limited amount of SAT-AIS data was purchased by EMSA during 2013 in order to support pilot projects and services in need of such information. EMSA also established a Collaborative Satellite AIS Forum for Member States in order to provide an arena in which Member States with emerging national capacity can discuss issues of common interest and identify areas for cooperation and mutual support.

THETIS not only registered excellent performance throughout 2013, without any disruption to the quality and continuity of the service provided, it also assumed new functionalities. The Mobile Client application continued to be used by Port State Control officers to work on board ships while not connected to the main systems. THETIS provides a powerful tool to support Member States; it is a single window information system combining port call information from Paris MoU members, and inspection data from Port State Control and the ro-ro ferry surveys, and stores information from the Recognised Organisations at ship level.

Finally, EQUASIS continued its valuable contribution to the shipping industry by providing accurate and reliable ship safety related information. In 2013 the agreements with the Latin America MoU (Acuerdo de Viña del Mar) and the Caribbean MoU were finalised and both MoU have been added to the data providers. Discussions for incorporating Indian Ocean MoU as a data provider are still on going. The republic of Brazil has joined the supervisory committee, thus contributing to the annual Equasis budget. Furthermore, on 2013 the mobile application of Equasis was successfully launched.

Pollution response services

In 2013, procurement procedures were launched in relation to the Network of Stand-by Oil Spill Response Vessels, covering the Northern North Sea, the Atlantic North, the Aegean Sea and the Adriatic Sea. By procuring the new and replacement vessels through a single tender procedure, composed of four different lots, the Agency was able to undertake the procurement in an efficient manner. At the end of 2013, 18 fully equipped vessels were under contract with the Agency.

The implementation of the Hazardous and Noxious Substances (HNS) Action Plan continued, including maintaining and evaluating the Marine Intervention in Chemical Emergencies network MAR-ICE service.

Communication

The Agency continued to improve its public information tools with the aim of keeping stakeholders up to date. Dedicated publications and leaflets were published to explain individual tasks of the Agency. Special emphasis was put on web-related communication and on the EMSA's visual identity. Social media networks were also used to distribute EMSA news among our stakeholders.





EU drugs and maritime agencies open doors from 10.30 to 16.30 to celebrate inauguration of Praça Europa





Interested members of the public were invited stop by and gain an insight into Lisbon's two EU agencies.

MAIN COMMUNICATION TOOLS PRODUCED IN 2013

EMSA Work Programme 2013

EMSA Annual Report 2012

12 monthly newsletters

Updates to Agency website, intranet and extranet

Press releases as required

Reports, inventories and audio-visual material linked to EMSA's pollution response activities

4 quarterly training and cooperation newsletters

Participation in Adriatic Spill 2013 exhibition

Development of e-survey tools

Regular updates were also made to the Agency's website (www.emsa.europa.eu).

In the area of media relations, EMSA continued to invite maritime journalists aboard EMSA's oil spill response vessels during quarterly drills and several articles were provided to specialist maritime publications.

1.3 GENERAL OVERVIEW OF PRIORITIES FOR 2014

As in 2013, the Agency will continue to assist the Commission and the Member States in accordance with its revised Founding Regulation. The Agency will continue to work with the Commission and the Member States to maximise the added value to be gained from the programme of visits and inspections and will ensure that technical assistance is provided and training, workshops and meetings are held as required. In particular, further assistance will continue to be provided with the implementation of the third maritime safety package, focussing on Directive 2009/18/EC on Accident Investigation, Directive 2009/16/EC, as amended, on Port State Control, including the social dimension of shipping; the implementation of Directive 2012/33/EC, amending Directive 1999/32/EC as regards the sulphur content of marine fuels; and support for the regime implementing Directive 2009/20/EC on Shipowner Insurance for Maritime Claims. It will also support new Commission initiatives related to passenger ship safety, as well as to the proposal on the monitoring, reporting and verification of carbon dioxide emissions from maritime transport.

Continued effort will be made to deliver maritime information services to Member States and the Commission, through the various maritime systems hosted at, or provided by, the Agency: THETIS, Central SafeSeaNet, CleanSeaNet, the EU LRIT Cooperative Data Centre and EMCIP. The Agency will also continue to provide wider assistance to the maritime community through other information systems, such as RuleCheck, MaKCs and the Marine Equipment Database (MarEd Website). In addition, the hosting of the LRIT

International Data Exchange will continue. Further improvements to the data quality and reliability of the systems will remain a priority.

In the field of pollution preparedness and response, the Agency will maintain an efficient, state-of-the-art Network of Stand-by Oil Spill Response Vessels to combat ship-sourced pollution in European waters, as well as provide the European satellite oil spill monitoring and vessel detection service, CleanSeaNet. The Agency will start phasing-in new tasks related to response to spills from oil and gas installations by setting up a dispersant capability complementing existing arrangements. The current CleanSeaNet service can be made available to authorities in charge of oil and gas installations. However, as no additional resources have been allocated for this purpose, the current coverage cannot be extended.

Assistance will be provided to Member States and Commission for the implementation of Directive 2010/65/EC on Reporting Formalities, in particular through the development of SafeSeaNet Version 3 for the exchange of relevant information between Member States, and the development of a "blueprint" for the National Single Windows to be developed by the Member States.

Assistance will be provided to Member States and Commission for the implementation of Directive 2012/33/EC amending Directive 1999/32/EC as regards the sulphur content of marine fuels. The said assistance will be guided by the specific needs of the Member States as highlighted in the relevant questionnaire prepared by the Agency and/or raised by Member States at the sulphur directive implementation workshop.

EMSA will support the Commission in preparing the planned revision of Directive 2002/59/EC establishing a Community vessel traffic monitoring and information system, and the implementation of Directive 2010/65/EU on Reporting Formalities.

The Agency will continue to follow developments within the European Coast Guard Functions Forum for potential future synergies.

European Neighbourhood Policy countries will be assisted insofar as additional resources are made available under relevant EU programmes. In particular, in 2014, the Agency will continue to manage the SAFEMED III project.

The implementation of additional ancillary tasks, as requested by the Commission and Member States, will have to be decided on a case-by-case basis and will only be carried out subject to the availability of resources. This category of task does not at this stage warrant a dedicated section in the work programme.

The necessary resources to undertake the tasks outlined in this work programme both in terms of staff and financial means are reduced, as identified in the Budget 2014 and in the 2014 Establishment Plan.

1.4 OPERATIONAL TASKS OF EMSA IN 2014

The Agency's activities in the fields of safety, security and prevention of pollution and response to pollution are categorised as follows:

- ▶ Visits and inspections to monitor the implementation of EU legislation at the request of the Commission;
- ► Technical and scientific assistance to the Commission and the Member States and facilitating technical cooperation between Member States' maritime authorities and the Commission in specific fields;
- ▶ Vessel traffic information, maritime monitoring and other information services;
- Marine pollution preparedness, detection and response.

The most important activities in each category are highlighted in this work programme.

Chapter 2

Visits and inspections to monitor the implementation of EU legislation





EMSA verifies how EU maritime legislation is implemented in practice.

INTRODUCTION

Visits and inspections have been a task of the Agency since its establishment in 2002. There are three different elements, forming a consolidated field of activity:

- ▶ The Commission has been entrusted with assessment tasks by EU legislation and has delegated the work of inspections to the Agency: for example, the inspection of Classification Societies and the inspection of educational and training systems for seafarers in third countries (STCW).
- ▶ The Commission has requested the Agency to verify the implementation by Member States of EU maritime legislative acts. There are several reasons for verifying how the legislation is implemented in practice, including: ensuring correct implementation of EU law; detecting gaps in the national safety system; and improving the efficiency and effectiveness of the measures in place. The Agency thus carries out visits to Member States in accordance with Article 3 of its Founding Regulation, following the methodology for such visits as approved by its Administrative Board.
- ▶ Finally, the Agency undertakes horizontal analyses of visit and inspection reports, with a view to providing an overall picture of the level of implementation and the effectiveness of the measures across the European Union, as well as identifying best practice and lessons to be learnt, thereby promoting, where appropriate, a harmonised approach.

The length of the visits is determined by the scope of the Directive and the directions from the Commission. EMSA will continue to maximise the efficient use of staff resources for both the Member State and the Agency (currently, many visits now last only two to three days), while ensuring that the visits are robust enough to support any follow-up action.

2.1 CLASSIFICATION SOCIETIES

Classification societies are organisations that establish and apply technical standards (rules) in relation to the design, construction and survey of ships. They supervise and certify that ships are built according to these standards and continue to comply with them throughout their operational lives. Classification societies also perform statutory surveys and certification tasks on behalf of the Flag States that have authorised them. They have, therefore, a crucial role in upholding safety standards in shipping. Regulation (EC) No 391/2009 provides that only those organisations meeting certain criteria can be granted EU recognition that allows them to be authorised to carry out statutory tasks – as EU Recognised Organisations - on behalf of the EU Member States. In order to verify that they continue to meet the criteria laid down in the relevant EU legislation, the Commission periodically assesses all Recognised Organisations. Within this framework, the Commission has, since 2004, tasked the Agency to carry out inspections of Recognised Organisations on its behalf.

In 2014, the Agency will continue to carry out inspections to support the monitoring of the activities of EU Recognised Organisations and, when requested by the Commission, visit classification societies for which EU recognition has been requested by a Member State.

Regulation (EC) No 391/2009 requires that the Commission carries out an assessment of each Recognised Organisation at least every two years.

At the time of writing, discussions are on-going with the Commission in order to further develop the "risk-based" approach to inspections of Classification Societies. Inspections of two operational offices and the Head Office per two-year assessment cycle are the minimum necessary to get a picture of a globally distributed ROs and to give confidence in assessments that are based on the inspection results. Risk-based prioritisation across the inspection programme will determine which ROs will be subject to additional, or more intense, inspections.

The inspection programme will prioritise resources by using a smaller inspection team, reducing the inspection scope and sampling fewer files in the inspection of some ROs, thus freeing resources to focus more on others.

The principal basis for prioritisation will be the Commission's assessments and in particular, the major non-conformities identified and the follow-up required. Other factors related to safety and pollution prevention that will be taken into account include the risk profile of an RO's fleet, ventures into new markets, information received e.g. from PSC or Member State monitoring reports, and findings within the inspection and assessment cycle.

The Member States that proposed the initial recognition of the Recognised Organisations to be inspected will continue to be invited by the Commission to take part in these inspections. At the request of a Member State, the Agency will provide appropriate information resulting from the inspections in accordance with Article 2.3(c) of its Founding Regulation.

The Agency will prepare end-of-cycle inspection reports for each recognised organisation, with the objective of facilitating the Commission's overall assessment by grouping and combining the Agency's findings under the relevant requirements and criteria set out in the RO Regulation. As appropriate, the Agency will also provide technical recommendations to the Commission for the purpose of the assessments thereof.

Upon request of the Commission, the Agency will provide technical assistance in the monitoring of the ROs' progress in the implementation of Article 10.1 'Mutual Recognition' as well as in the follow-up of the assessment of the Quality Assessment and Certification Entity, which the Recognised Organisations set up in 2011 in accordance with the Regulation.

2.2 SYSTEMS FOR MARITIME EDUCATION, TRAINING AND CERTIFICATION OF SEAFARERS

A large number of seafarers holding certificates issued outside the European Union work on board EU flagged vessels. Their numbers are growing and they



It is important to ensure the qualifications of those working on board EU flagged vessels meet the required STCW standards.

are filling an increasing number of senior officer positions. For safety reasons, it is important to ensure that their qualifications meet the required standards, as laid down by the STCW Convention.

In the past, individual EU Member States and the Commission visited labour-supplying third countries to assess the maritime education and certification systems based upon the international STCW standards. Directive 2008/106/EC on the minimum level of training of seafarers assigned this task to the Commission, assisted by the Agency. The Directive requires a similar approach as regards visits to the Member States. Hence, the Agency conducts visits to collect information on the implementation of the relevant provisions in both Member States and third countries. Each first visit gathers information from different agencies of the Administration, as well as selected, representative Maritime Education and Training (MET) institutions (maritime universities, nautical schools and training centres). Such visits have, therefore, been in-depth and thorough.

According to the Directive, the implementation by Member States and third countries has to be verified and assessed over a five-year rolling cycle. In addition to the 28 Member States and two EFTA/EEA States, there are currently around 50 third countries to be covered under this regime. Initially, inspections focussed on the third countries, with EU Member States featuring from 2007 until 2012 when the cycle of visits to Member States was completed.

July 2014 is the deadline for Member States to transpose the amendments to Directive 2008/106/EC introduced by Directive 2012/35/EU, which include the 2010 Manila amendments to the STCW Convention and Code. Following adjustments and testing of the inspection methodology to incorporate the Manila amendments, including the transitional provisions undertaken in 2013, the 2014 programme is expected to see the start of the second cycle of visits to Member States together with further inspections for the re-assessment of third countries under the amended Directive, which will be prioritised according to criteria established jointly with the Commission.

Additional assistance will also be provided to the Commission in the preparation of the assessments and analysis of any follow-up actions.

Following a request by the Commission, from 2014 the Agency plans to check as part of its inspections and visits how third countries and EU Member States recognise and monitor medical practitioners.

2.2.1 INSPECTIONS OF MARITIME EDUCATION, TRAINING AND CERTIFICATION SYSTEMS IN THIRD COUNTRIES

There will be five inspections of third countries in 2014, which will be planned in consultation with the Commission. As a priority, they will take place in countries for which a Member State has requested recognition, to enable it to recognise for the first time, the certificates of competency issued by those countries. In addition to any new inspections, the Agency will continue to re-inspect some third countries in accordance with the priorities of the

Commission based on the outcome of its assessments and on the time that has elapsed since the previous inspection.

2.2.2 VISITS TO MEMBER STATES TO MONITOR THE IMPLEMENTATION OF DIRECTIVE 2008/106/EC ON THE MINIMUM LEVEL OF TRAINING FOR SEAFARERS.

A new cycle of visits to Member States will start in 2014, with two to three such visits envisaged. The priority for these visits will be based on the outcome of the Commission's assessments under the first cycle and on the time that has elapsed since the previous visit.

2.3 MONITORING THE IMPLEMENTATION OF THE PORT STATE CONTROL DIRECTIVE IN MEMBER STATES AND EFTA/EEA STATES

Port State Control has become one of the most effective instruments to verify that ships comply with international safety and pollution prevention regulations. Port State Control inspections need to be carried out in a harmonised way to ensure equivalent safety standards and to avoid distortion of competition. At the request of the Commission, the Agency visits Member States' administrations and their ports to verify the implementation of PSC rules and procedures within the European Union.

For 2014 the Commission has requested the Agency to monitor the implementation of Directive 2009/16/EC on PSC by undertaking three to five visits to Member States.

The Agency will also continue assisting the EFTA Surveillance Authority in monitoring the implementation of the Port State Control Directive by Norway and Iceland, with one visit planned.

2.4 MARITIME SECURITY

The international measures taken by the IMO to improve security standards in shipping (SOLAS chapter XI-2 and the ISPS Code) have been transposed into Union law under Regulation (EC) No 725/2004 on enhancing ship and port facility security. At the same time, the Agency was tasked to provide the Commission with technical assistance in the performance of its inspections under Regulation (EC) No 725/2004 except for port facilities and ports. Under the revised Founding Regulation, the Agency was given a new task and may now also provide expertise on port facility inspections carried out by the Commission under Regulation (EC) No 725/2004.

Following agreement with the Commission of revised Working Arrangements for maritime security inspections in October 2013, the Agency expects that assistance for port facility security inspections will start in 2014, on a similar basis to the assistance that has been provided in the past.

The Decision on maritime security inspections for 2014 was adopted by the Commission in October 2013 and as in previous years provides for inspections of Member States' administrations and port facilities, including a sample of



EMSA may now also provide expertise on port facility inspections.

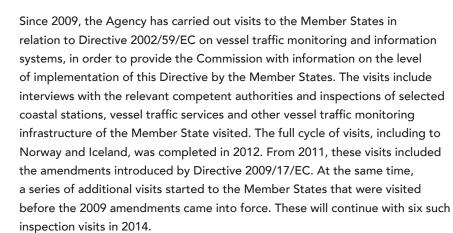
ships, Recognised Security Organisations and companies. The Agency will continue to provide assistance as requested by the Commission.

In addition, the Agency will continue to provide assistance to the EFTA Surveillance Authority when requested for maritime security inspections in Norway and Iceland based on a similar Working Arrangement to that agreed between the Agency and the Commission. As in previous years, two to four inspections are anticipated.

2.5 MONITORING OF THE IMPLEMENTATION OF OTHER EU MARITIME TRANSPORT LEGISLATION

Over a number of years, the Commission has requested the Agency to carry out visits to Member States to verify the effective implementation of other Union law in the field of maritime safety and marine pollution.

The Agency will continue the cycle of visits to Member States focusing on aspects of Union passenger ship legislation, namely Directive 98/41/EC on the registration of persons sailing on board passenger ships operating to or from ports of the Member States of the Community. Two to three such visits are planned for 2014.



In 2010, the Agency started a programme of visits to Member States to assess the implementation of Directive 96/98/EC on Marine Equipment by the national administrations. It is expected that two visits will be undertaken in 2014.

In 2011, a cycle of visits to Member States was started, to monitor the implementation of Directive 2009/18/EC establishing the fundamental principles governing the investigation of accidents (Accident Investigation Directive) in the maritime transport sector, with a particular focus on the new obligations for Member States. The Commission is required to carry out an evaluation of the Directive's implementation by June 2016. As part of the cycle of visits contributing to this evaluation, a further five visits are expected to take place in 2014.

The Agency has been requested by the EFTA Surveillance Authority to carry out a similar programme of visits to Norway and Iceland and one such visit, in respect of passenger ship legislation, is planned for 2014.



EMSA is planning visits to Member States to check the registration arrangements in place for those sailing on board passenger ships.

Regulation (EC) No 392/2009 on the liability of carriers of passengers by sea in the event of accidents calls for the Agency's assistance to the Commission in preparing a progress report on the implementation of the Regulation by the end of 2015. Thus, the Agency may be requested by the Commission to carry out visits to Member States to assess compliance with the rules of this Regulation. The possibility to extend the scope of this Regulation to all classes of domestic carriage will also need to be assessed in the light of the information produced by these visits.

Finally, the Commission may request the Agency to visit Member States to verify the implementation of other Union law in the field of maritime safety or ship-sourced pollution.

2.6 HORIZONTAL ANALYSIS OF VISIT AND INSPECTION REPORTS

The Agency's 5-year strategy identifies the potential added value of developing "objective, comparable audit information and generic findings based on analysis of completed inspection cycles in order to be able to provide recommendations that may bring improvements to maritime safety and maritime safety legislation resulting from observed practices".

The revised Founding Regulation states in Article 3(5) that "Where appropriate, and in any case when a cycle of visits or inspections is concluded, the Agency shall analyse reports from that cycle with a view to identifying horizontal findings and general conclusions on the effectiveness and cost-efficiency of the measures in place. The Agency shall present this analysis to the Commission for further discussion with Member States in order to draw any relevant lessons and facilitate the dissemination of good working practices."


The Agency will continue in 2014 to provide analyses of sets of reports following visits and inspections monitoring the range of applicable legislation on EU maritime safety, in order to arrive at horizontal conclusions, to identify best practices, lessons to be learnt and improvements to the current legislation as appropriate. These reports will also assist the Commission with impact assessments, ex-post policy evaluations and reporting obligations in relation to its legislative work programme, and therefore the Agency will take account of the Commission's standard framework and methodology for this purpose. There will also be an on-going discussion with the European Commission on possible subjects for future analysis.



EMSA seeks to bring improvements to maritime safety legislation by observing existing practices, as highlighted in the recently adopted 5-year Strategy.

Chapter 3

Providing Member States and the European Commission with technical and scientific assistance and facilitating technical cooperation between Member States' maritime authorities and with the European Commission



INTRODUCTION

EMSA provides technical assistance to Member States and the Commission in the following fields:

- ▶ Port State Control
- ► Accident Investigation
- Classification Societies
- STCW and social dimension of shipping
- ▶ Ship Safety Standards and Marine Equipment
- Equasis, Statistics and Maritime Information
- Prevention of pollution by ships
- Liability and Compensation

Moreover, training is provided on a regular basis for experts coming from relevant national authorities.

3.1 PORT STATE CONTROL

3.1.1 PARIS MOU

In 2014 EMSA will continue to support the Commission in its participation in all the structures of the Paris Memorandum of Understanding on Port State Control. Subject to ongoing debate within the Paris MoU, regarding possible efficiency gains from a revised allocation of support functions, EMSA may be asked to take on additional tasks in relation to the support of the Paris MoU. In 2012, the first such task transferred to the Agency was the management of the learning modules originally developed by the Paris MoU Secretariat and since revised by EMSA. During 2013, Business Intelligence functions have also started being provided predominantly by an enhanced facility operated by the Agency.

3.1.2 COMMON TRAINING

The development of harmonised training tools for Port State Control Officers, in cooperation with the Paris MoU, is another important task for the Agency, referred to in the Directive 2009/16/EC on Port State Control. EMSA will continue to operate its e-learning platform MaKCs, which will be further expanded and modernized to respond to the increased complexity of the Port State Control activity. The Agency will also continue to maintain and update RuleCheck, the database on maritime legislation that it has developed and which is now extensively used throughout the EU and the Paris MoU. Finally dedicated training for current and future users of the THETIS system will be ensured, to include the obligations stemming from the Directives it supports.

3.1.3 IMPLEMENTATION ISSUES

The visits to Member States mentioned under section 2.3 offer the opportunity to obtain a clear view of the weaknesses and strong points of the implementation of the Directive. The lessons learned will be used among others for the improvement of the training programme, the supporting tools and the PSC system, where appropriate.



EMSA will assist the Commission in ensuring the publication of information as foreseen by the Directive (i.e. the list of companies with a low and a very low performance and information on detentions, prevention of operations and refusal of access) based on the relevant implementing rules adopted by the Commission.

As regards ro-ro ferries, EMSA will continue to administer the database, which is an integral part of THETIS. It contains inspection reports completed pursuant to the survey regime established by Directive 99/35/EC on a system of mandatory surveys for the safe operation of regular ro-ro ferry and high-speed passenger craft services. It will continue to monitor the application of the regime. This includes the provision of technical assistance to Member States to ensure harmonised inspection procedures and publication of data as necessary.

EMSA will contribute to the work done by the Commission linked to the entry into force of the directive amending Directive 2009/16/EC on Port state control aimed to ensure an effective enforcement of the Maritime Labour Convention.

THETIS will continue to support the PSC functions stemming from the enforcement of Directive 2009/20/EC on insurance of shipowners. EMSA will also continue to convene the THETIS User Group, which supports the Agency in developing and updating functionalities also linked with other tools (i.e. SafeSeaNet).

Building on the analysis of other EU legislation with respect to control provisions established in 2008 and the experience gained with the development, operation and implementation of the THETIS system, the Agency will further explore ways to exploit all the potential of the information system to support implementation in other areas.



The European Marine Casualty Information Platform was set up to enable the gathering of objective, reliable and comparable information on maritime safety.

3.2 ACCIDENT INVESTIGATION

EU legislation governing the investigation of accidents in the maritime transport sector⁵ implies obligations for the Member States to, among others, ensure proper safety-focused investigation systems; investigate very serious marine casualties and decide on the investigation of others, in particular the serious casualties; publish commonly structured investigation reports; properly follow up the safety recommendations arising from the investigations; and populate the EMCIP casualty information platform.

The Accident Investigation Directive is supported by two Commission Implementing Regulations. One is Regulation (EU) No 1286/2011, which established a Common Methodology for investigating marine casualties and incidents. This regulation is intended to facilitate harmonisation of practice and to provide a better basis for verification of the Directive's implementation. Following EMSA's role in the formulation of the Common Methodology, the Agency will continue to provide related technical assistance to the Member States.

The second implementing regulation is Regulation (EU) No 651/2011 which lays down the rules of procedure for the Permanent Cooperation Framework (PCF). The PCF was established by Article 10 of the Directive in order to allow Member State investigative bodies and the Commission to establish best modalities of cooperation in accident investigation activity. In terms of this regulation, EMSA provides the PCF's secretariat. Within this ambit, the Agency will continue to provide in 2014 the necessary assistance to the Commission and the Member States, in the organisation of the 4th PCF meeting and support to the various Working Groups appointed by the PCF.

The Agency is also charged with the project management and financing of the "European Marine Casualty Information Platform (EMCIP)", a tool that, since 2009, stores, shares and analyses casualty data and investigation reports notified and submitted by the Member States, in terms of Directive 2009/18/EC.

Following the significant development in 2013 and the completion of the mechanism allowing Member States to transfer accident investigation information from EMCIP to the IMO Global Integrated Shipping Information System (GISIS), thus saving Member States duplication of data entry into both systems, the Agency will continue and complete the similar arrangement for data transfer to the Helsinki Commission (HELCOM). Additionally, the Agency will further cooperate with EUROSTAT in the future production of maritime safety statistics. Further new enhancements of EMCIP, particularly in terms of additional display functions and increased flexibility of use will be developed in 2014.

⁵ Directive 2009/18/EC of the European Parliament and of the Council of 23 April 2009 establishing the fundamental principles governing the investigation of accidents in the maritime transport sector and amending Council Directive 1999/35/EC and Directive 2002/59/EC of the European Parliament and of the Council.

Proper use of the database is essential for later analysis of casualty data. As a consequence, EMSA will convene the EMCIP User Group which supports the Agency in improving functionalities and user protocols. Such interaction with the system users has proven to be indispensable over the years and the Agency will continue to host these activities in 2014.

Following the adoption of the revised Founding Regulation, the Agency will be looking at ways to provide operational support to Member States in their investigation of serious or very serious accidents should this be requested, as well as supporting cooperation between Member States, without prejudice to Member States' obligations under the Accident Investigation Directive.

The revised EMSA Founding Regulation established the Agency's role in the analysis of accident investigation reports with a view to identifying added value at Union level in terms of any relevant lessons to be learnt. Since 2012 the Agency has been developing a methodology for such analysis, for submission to the Commission and the Member States. In 2014, this methodology will have been refined to take account of comments from the Member States and the Commission and will be regularly implemented in the analysis of individual accident investigation reports.

The Agency will continue assisting the Commission and Member States with initial abstract data analysis and development of trend monitoring mechanisms, and eventually help in the development of Commission initiatives for the improvement of existing European legislation and promotion of new technical requirements.

Finally, also within the context of the revised Founding Regulation, it is foreseen that, on the basis of data provided by the Member States, in accordance with Article 17 of Directive 2009/18/EC, the Agency shall compile a yearly overview of marine casualties and incidents.

3.3 CLASSIFICATION SOCIETIES

The Agency will continue to provide technical assistance to the Commission in both the European and international context. The Agency will continue to provide assistance with the implementation of all aspects of Directive 2009/15/EC and Regulation (EC) No 391/2009 on EU Recognised Organisations as appropriate and will also seek to further streamline, adjust and adapt the inspection task to improve its effectiveness.

In particular, the Agency expects to support the Commission's assessment as regards the implementation by ROs of the requirements of Article 10 of Regulation (EC) No 391/2009 concerning progress of harmonisation of rules and procedures and mutual recognition of certificates for materials, equipment and components and their overall implementation, in support of the requirement for the Commission to submit a report to the European Parliament and Council by 17 June 2014.



EMSA will look to streamline the inspection task and thereby enhance its effectiveness.



EMSA can be called on by the Commission and Member States in 2014 to support the implementation of the Maritime Labour Convention.

Also, the Agency expects to support the Commission in the follow-up of the assessment of the Quality Assessment and Certification Entity set up by the Recognised Organisations in 2011, which the Agency inspected in 2012 (see section 2.1).

3.4 STCW AND THE SOCIAL DIMENSION

The STCW Information System, which became fully operational in 2012, includes descriptive information on the maritime education and training systems in Member States (developed under Phase 1). The System is also able to accommodate such data from the third countries inspected by the Agency. This descriptive and non-confidential information supports the activities of the Agency's Visits and Inspections Unit and assists in selecting institutions to be visited. Such centralised updated information is not available elsewhere. Under Phase 2, the System is, in addition, able to compile data on numbers of seafarers holding valid certificates of competency and endorsements issued by EU Maritime Administrations, thus providing reliable statistical information on the availability of seafarers for the fleets flagged in the EU, once it is populated with data provided by the EU maritime administrations under the provisions of Directive 2008/106/EC as amended.

In this way, the Agency will facilitate cooperation between the Member States and the Commission in gathering and analysing data on seafarers, as foreseen in the revision of the Founding Regulation.

The Member States may also consider using data from the STCW-IS to identify those third countries that may be more relevant for their fleets and to suggest the ones that should be prioritised for re-assessment by the Commission and consequent inspection by the Agency.

In the light of the outcome of the work of the Task Force on Maritime Employment and Competitiveness which was established by the Commission and reported in 2011, and following envisaged initiatives by the Commission in relation to the social aspects of shipping (the Social Agenda for Maritime Transport), in 2014 the Agency may be called upon to assist the Commission and the Member States further in the implementation at EU level of the Maritime Labour Convention (in particular, for the Flag State and Port State aspects of Directive 2009/13/EC) as well as in additional initiatives to facilitate voluntary exchange of best practices in maritime education and training in the Union.

3.5 SHIP SAFETY STANDARDS AND MARINE EQUIPMENT

In 2014 EMSA will provide technical advice and assistance to the Commission related to the follow-up or amendment of EU maritime safety legislation in the field of ship safety, construction standards and marine equipment.

3.5.1 SHIP SAFETY STANDARDS

EMSA experts will assist in the development of the European Union maritime legislation related to ship safety standards. This task will include the monitoring of international standards and the technical assessment of national legislation implementing the EU maritime safety *acquis*.

The monitoring of the IMO's work in the field of ship safety standards, including the reporting on developments in the relevant international legislation will be continued. This task entails technical evaluation of IMO submissions and technical assistance in the preparation of submissions to IMO as appropriate. EMSA will advise the Commission on the development of the Goal Based Standards approach and its impact upon European maritime safety legislation.

EMSA experts will also play an active role in assisting the Commission as requested at the meetings of the expert working group created through COSS (Committee on Safe Seas and Prevention of Pollution from Ships) for certain issues related to the implementation of ship safety standards legislation.

In addition technical support will be provided regarding technical regulations notified by Member States to the Commission in accordance with Directive 98/34/EC, laying down a procedure for the provision of information in the field of technical standards and regulations.

EMSA currently provides support in the following fields:

- Passenger ship safety:
 - Domestic passenger ship safety (Directive 2009/45/EC);
 - Safety of ro-ro passenger ferries and high speed passenger craft in regular service (Directive 99/35/EC);
 - Specific stability requirements for ro-ro passenger ships (Directive 2003/25/EC);
 - Registration of persons sailing on-board passenger ships operating to or from ports of the Member States of the Community (Directive 98/41/EC).

EMSA will continue to provide support to the Commission with technical assessment concerning the implementation of Directive 2009/45/EC, including the evaluation of the notifications of exemptions.

In 2014 assistance will be provided to the Commission and the Member States during the work at the IMO as regards damage stability of passenger ships in general, including ro-pax vessels. A specific project will be launched, at the request of the Commission, for a study assessing the acceptable and practicable risk level of passenger ships related to damage stability. At the request of the Commission, EMSA will also provide technical support on the longer lower holds file.

EMSA will also provide technical support to the Commission and ESA (EFTA Surveillance Authority) concerning the follow-up and monitoring of the Directive 1998/41/EC on the registration of persons sailing on board passenger ships operating to or from ports of the Member States.

▶ Safety regime for fishing vessels (Directive 97/70/EC):

EMSA will continue to provide technical support to the Commission and the Member States (and Norway and Iceland), particularly focusing on safety standards for building and operation of fishing vessels, notably following the Agreement accepted in Cape Town in 2012.

3.5.2 MARINE EQUIPMENT

As regards Directive 96/98/EC on Marine Equipment, the Agency provides two main types of services: technical and operational support. Various tasks will be performed, the most important of which will be the continued assistance to the Commission during the implementation process concerning the revised Marine Equipment Directive.

EMSA will monitor essential requirements and testing standards for marine equipment in order to provide the Commission with the necessary information to update the Directive's technical annexes at least once a year. In order to improve cooperation with the European standardisation bodies (i.e. CEN-CENELEC and ETSI) EMSA will continue to develop working arrangements with them.

In 2014 EMSA will continue to support the Commission in the process of updating the annex to the Mutual Recognition Agreement (MRA) on marine equipment between the EU and USA.

Concerning the notified bodies, EMSA will keep on monitoring the work done within the notified bodies' technical group (MarED) and the management of the respective database of approved equipment (MarED database).

Finally, the technical examination of submissions under Article 13 of the Marine Equipment Directive (safeguard clause) will be carried out in support of the Commission.

The ongoing reform of the Marine Equipment Directive might be completed in 2014. EMSA will assist the Commission in the implementation of the new legal framework, including preparatory work as necessary.

3.5.3 THE HUMAN ELEMENT

EMSA will continue to provide technical assistance to the Commission and Member States regarding the follow-up of, and possible amendments to, Regulation (EC) No 336/2006 on the International Safety Management (ISM) Code and its implementing rules. As regards ISM, and at the request of the Commission, EMSA will assist with the consolidation of the MS reports concerning the implementation of Regulation (EC) No 336/2006 covering the period for the two years 2011 and 2012.

Furthermore, when and where appropriate, technical assistance will also be provided for the enforcement of Directive 2009/13/EC on the Maritime Labour Convention (Flag State and Port State aspects).



With the Marine Equipment Directive reform close to completion, EMSA will be expected to offer support to the Commission on implementation.



3.6 EQUASIS, STATISTICS AND MARITIME INFORMATION

The Equasis information system presents safety and quality-related information on the world's merchant fleet with a particular focus on information on port State control inspections, class and P&I cover. The information is supplied by several port State control regions and various industry-based organisations. The data is accessible freely on the internet.

EMSA is a signatory of the EQUASIS Memorandum of Understanding on behalf of the Commission. In June 2008, the Equasis Supervisory Committee mandated EMSA to take responsibility for the hosting of the Management Unit of Equasis. This task started in 2009 and will continue in 2014. The process for the publication of annual statistics on the world's fleet is now more efficient, but the improvement of the content and layout is ongoing and will continue in 2014, in order to provide clearer, accurate and more relevant data for users. In this respect the ongoing negotiations for those MoUs that are not yet providing data will be continued. Furthermore, in 2014 a formal procedure for the accreditation of companies wishing to become data providers will be introduced. The internal MARINFO information system contains data collected from commercial providers on ships' characteristics, accidents, movements, demolitions, new buildings, ownership, etc. In 2014, following the implementation in 2012 of a new framework of data services from external providers, the Agency will continue to produce analyses based on recently acquired sets of parameters (such as engine data for calculation of ships' emissions, oil cargo movement information, or details of oil and gas platforms). The Agency hopes that by producing regular statistics, ad hoc analyses and studies on specific topics it can continue working towards better integration, analysis and dissemination of relevant externally acquired maritime data, together with other data sources belonging to the Member States and available in-house, such as the SafeSeaNet Data warehouse⁶, that will be ready in 2014 and should enhance statistics on maritime vessel traffic in the EU based on reporting information from the Member States.

⁶ In accordance with the SafeSeaNet Interface and Functionalities Control Document (IFCD), the Agency is obliged to archive data (offline) for a period of five years. The SafeSeaNet Data warehouse is the tool to meet this requirement. The Data Warehouse can also be used to generate statistics based on SafeSeaNet data.

The Agency will continue its ongoing effort, internally and through cooperation with the other EU institutions and other interested parties, to obtain and produce the best possible information and statistics on maritime safety and related matters.

3.7 PREVENTION OF POLLUTION BY SHIPS


3.7.1 PORT RECEPTION FACILITIES

EMSA is assisting the Commission in monitoring the implementation of Directive 2000/59/EC on port reception facilities for ship-generated waste and cargo residues in the Member States.

- ▶ In particular, the work in 2014 will focus on: Assisting the Commission in matters related to the ongoing review of the Directive;
- ▶ Assisting the Commission and Member States in matters related to, and impacting upon, the implementation of the Directive, including international developments such as relevant amendments to the MARPOL Convention;
- ▶ Preparing the implementation of the waste notification message in SafeSeaNet⁷ (section 4.3) and, subject to a request from the Commission, considering a broader information and monitoring system pertaining to article 12 of Directive 2000/59/EC.

3.7.2 AIR EMISSIONS

Addressing the emission of greenhouse gases (CO₂) from ships is a key topic currently considered both in the EU and internationally. EMSA will continue to support the Member States and the Commission in this area. The Agency will provide technical assistance to the Commission in reviewing and assessing various models of voluntary and mandatory technical, operational and market-based measures available to meet the envisaged reduction targets in the future, depending on the regulatory choices made at IMO and as far as applicable at EU level. This will include contributions to the ongoing discussion on the proposed Regulation on the monitoring, reporting and verification of carbon dioxide emissions from maritime transport (MRV). Furthermore, EMSA will continue to support the Commission in relation to work in IMO to extend the Energy Efficiency Design Index (EEDI) to other ship types over the coming years and with analysing the implementation and enforcement of the first phase of the EEDI and Ship Energy Efficiency Management Plan (SEEMP) regulatory framework, which entered into force in January 2013.⁸



Sustained efforts towards effective emission control and energy efficiency.

 $^{^7}$ Pertaining to Directive 2010/65/EU on reporting formalities for ships arriving in and/or departing from ports of the Member States and repealing Directive 2002/6/EC.

⁸ Ancillary task, performed since 2012.

The Agency will continue to assist the Commission in the implementation of Directive 2012/33/EU amending Directive 1999/32/EC as regards the sulphur content of marine fuels. The amended Directive provides the possibility for the Commission to adopt implementing acts relating to several issues relevant to fuel sampling (such as the frequency of sampling; sampling methods; the definition of a representative sample of the fuel being tested; and the information to be included in a ship's log book and bunker delivery notes), analysis strategies, monitoring of emissions and Member States reporting obligations.


EMSA will provide technical expertise on these matters through a number of actions agreed with the Commission, including the development of guidance manuals in support of studies launched by the Commission. EMSA will also assist the Commission and Member States with the development of the guidelines on the form and content of Member States' reports and continue to support the Commission in the analysis of the Member States' yearly reports and in the preparation of the Commission's report required by Article 7(1) of Directive 1999/32/EC. In addition, EMSA will examine Member States' inspection and enforcement measures, including penalties, foreseen for breaches of the requirements stipulated in the revised Directive.

EMSA is also assisting the Commission with the implementation of the "Sustainable Waterborne Toolbox" initiative, which aims to help the sector improve its environmental performance, while simultaneously maintaining its competitive position. EMSA has been asked to assist with a number of tasks, including acting as the secretariat of the Expert Groups for LNG, the Expert Group on scrubbing technology and providing technical expertise in the discussions on the use of alternative emission abatement technologies and alternative fuels. In addition EMSA will contribute to the Technical Specifications of the tender for a study on the completion of an EU framework for LNG-fuelled ships and its relevant fuel provision infrastructure. Finally EMSA will support the Commission in the further implementation of the toolbox or potential introduction of EU-wide standards or guidelines for LNG bunkering, as required.

3.7.3 SHIP RECYCLING

The Agency will contribute to the work of the Commission on the recently adopted EU regulation on ship recycling and the ongoing work at IMO. In particular, EMSA will assist the Commission and the Member States, as requested:

- ▶ In the early implementation of the Ship Recycling Convention at EU level and the implementation of the specific EU legislation and guidance on ship recycling;
- ▶ In the activities of the IMO related to ship recycling;
- ▶ By following and analysing other related discussions at EU and international level.



3.7.4 BALLAST WATER

EMSA will continue to work on the action programme developed in conjunction with the request from the Commission and the Member States in order to assist and prepare Member States for the ratification, entry into force and enforcement of the 2004 IMO Convention for Control and Management of Ships' Ballast Water and Sediments, expected to enter into force in the near future.

3.7.5 OTHER ENVIRONMENTAL ISSUES

A significant number of environmental issues affect shipping but fall outside the scope of the EU maritime transport regulatory developments. Examples include the impact of Black Carbon emissions in the Arctic, the control and management of biofouling to minimise the transfer of invasive aquatic species and the overall implementation of the Marine Strategy Framework Directive. The Agency will follow these developments at international and EU levels and liaise as necessary with Commission services, but will only undertake specific actions at the request of the Commission where there is a clear connection to maritime transport and depending on available funds and human resources.

3.8 LIABILITY AND COMPENSATION

The Agency will continue to assist Member States with the ratification of international conventions and will follow relevant developments at international level. Priority will be given to the international conventions that may soon come into force, such as the HNS Convention. Assistance will be provided to the Commission and the Member States in the process of implementing Directive 2005/35/EC, as later amended by Directive 2009/123/EC, on shipsource pollution and on the introduction of penalties, including criminal penalties, for pollution offences in particular regarding follow-up measures to an EMSA study on the implementation of the Directive in practice, in terms of legal cases and other proceedings.

Increasing technical assistance and other support will be provided to the Commission and the Member States in the implementation of Directive 2009/20/EC on the insurance of shipowners for maritime claims, in particular through the Port State Control mechanism, also bearing in mind Directive 2002/59/EC as amended establishing a vessel traffic monitoring and

information system, which obliges EU countries to set up places of refuge to accommodate ships in distress. The Agency will also assist with monitoring the implementation of the requirements of Regulation (EC) No 392/2009 ('Athens Regulation') on the liability of carriers of passengers by sea in the event of accident, particularly in view of the coming into force of the Athens Convention in April 2014 – to which both the Member States and the EU are parties.

3.9 TRAINING AND COOPERATION

3.9.1 ASSISTANCE TO EMSA MEMBER STATES AND IPA COUNTRIES

Training activities are organised by EMSA for Member States on a regular basis. Priorities regarding the Agency's training activities take into account national requests as well as the recommendations expressed by the established consultative bodies, notably the EMSA Consultative Network for Technical Assistance and cooperation (CNTA), active since 2006 and with representatives from the maritime administrations of the 28 EU and two EFTA/EEA Member States, and the Permanent Cooperation Framework established under Directive 2009/18/EC. Training sessions and exchanges of best practice will cover as usual all fields of EMSA's mandate: port state control, ship security, traffic monitoring, port reception facilities, marine equipment, pollution response, implementation of EU law, etc.

The training workshops envisaged to be organised by EMSA include:

- ▶ Training seminars on port State Control procedures for Paris MoU members;
- ▶ Dedicated training for current and future use of the THETIS system;
- Core Skills for Accident Investigator courses;
- ▶ Different training courses for accident investigators such as "Voyage Data recorder and electronic evidence".

Up to 14 training workshops will be organised in the areas mentioned above, focusing on the existing EU maritime legislation. The portfolio of training material is continuously improved and revised in order to be rapidly available to different beneficiaries.

The Agency will continue to be involved in ad hoc EU funded projects for acceding, candidate and potential candidate countries (IPA) focussing on technical assistance for the approximation of their maritime legislation to that in force in the EU. Actions include ad hoc trainings, information days in participating countries, exchange of expertise and other technical assistance activities.

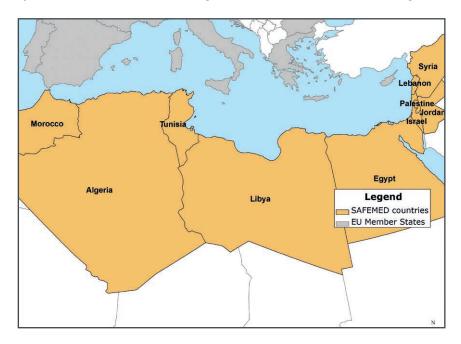


3.9.2 ASSISTANCE TO EUROPEAN NEIGHBOURHOOD POLICY PARTNER COUNTRIES AND TO COUNTRIES TAKING PART IN THE PARIS MEMORANDUM OF UNDERSTANDING ON PORT STATE CONTROL: TRAINING ON EU MARITIME LEGISLATION

As stated in the preceding section, EMSA provides training on EU maritime legislation to the EU Member States. Participating EFTA/EEA Member States (Norway and Iceland) have also benefited from these services. In addition, candidate and potential candidate countries⁹ could be provided with similar assistance under certain conditions.

The amendment to the Agency's Founding Regulation has widened this area of activity. Upon the request of the Commission, and subject to the availability of relevant funds, the Agency may be tasked to provide relevant training also to all European Neighbourhood Policy (ENP)¹⁰ countries and countries taking part in the Paris MoU on Port State Control.¹¹

In line with this new amendment¹², the Commission entrusted the management of the SAFEMED III project to EMSA in 2013. The project contributes to the establishment of an overall well-functioning transport system in the Mediterranean, and guarantees the continuation of the regional



cooperation on maritime safety established under the previous EuroMed Transport SAFEMED I and II projects, with a greater emphasis on country specific needs. The project aims to: achieve an improved level of quality of maritime administrations; reduce marine pollution caused by ships; ensure provision of more complete information regarding vessel movements and increase sharing of data between countries; reduce the level of human error as a contributing factor in maritime accidents; contribute to more secure port facilities and vessels. Additionally, the project will also look at ways (mainly through pilot projects) to associate ENP countries with the use of EMSA's maritime services such as CleanSeaNet and the Network of Stand-by Oil Spill Response Vessels. EMSA will continue to support the Commission with an advisory role in the TRACECA II project for the Black Sea. In parallel, the Agency will further explore with the Commission other possibilities to assist ENP countries in the Black Sea region.¹³

The Agency may also provide assistance in case of pollution caused by ships as well as marine pollution caused by oil and gas installations affecting those third countries sharing a regional sea basin with the Union, in line with the EU Civil Protection Mechanism established by Council Decision 2007/779/EC, Euratom, and in analogy with the conditions applicable to Member States as referred to in paragraph (3) (c) of this Article. These tasks shall be coordinated with the existing regional cooperation arrangements related to marine pollution."

Orandidate Countries: Iceland (covered already as EFTA/EEA Member State), the former Yugoslav Republic of Macedonia, Montenegro, Serbia, Turkey; Potential Candidate Countries: Albania, Bosnia and Herzegovina, Kosovo (this designation is without prejudice to positions on status, and is in line with UNSCR 1244/99 and the ICJ Opinion on the Kosovo declaration of independence).

¹⁰ The following countries are covered by the European Neighbourhood Policy: Algeria, Israel, Occupied Palestinian Territory, Armenia, Jordan, Syria, Azerbaijan, Lebanon, Tunisia, Belarus, Libya, Ukraine, Egypt, Moldova, Georgia, and Morocco.


 $^{^{11}}$ Non-EU/EEA Member States or non-EU Candidate Countries part of the Paris MoU are: Canada and the Russian Federation.

¹² Article 2.5 of Regulation (EC) No 1406/2002 states that: "The Agency may, upon the request of the Commission, provide technical assistance, including the organisation of relevant training activities, as regards relevant legal acts of the Union, to States applying for accession to the Union, and, where applicable, to European Neighbourhood partner countries and to countries taking part in the Paris Memorandum of Understanding on Port State Control.

 $^{^{13}}$ This activity could result in an additional project-financed Contract Agent should EMSA be entrusted with the management of the relevant project.

Chapter 4

Vessel Traffic and Maritime Monitoring Services



INTRODUCTION

Streamlining and accelerating the exchange of information between maritime authorities on vessel movements, on maritime pollution from ships as well as from oil and gas installations, and on the condition of ships that call in European ports is a key element to ensure a high level of safety and environmental protection. The information systems developed and operated by EMSA, and the services they provide, contribute to this goal by performing reliably and delivering high quality data on a 24-hour basis to end-users. In 2014, EMSA will be particularly concerned with supporting users to ensure they make best use of the services available, and that they harness the full potential of maritime data both to increase their overview of activities in the maritime domain and to simplify their daily tasks.

The role of the Agency in supporting users has been extended by the revision to the Founding Regulation, which has given the Agency new core tasks and subsequently new user communities and associated authorities. Underpinning the activities of the Agency is, as always, a fundamental concern for improving maritime safety (1). For a number of years, EMSA has been supporting EU and Member State institutional bodies by providing access to (permitted) maritime data, and avoiding duplication of systems, in cases where this can help advance cooperation and exchange of information with third parties in the EU with a view to contributing to the overall efficiency of traffic and transport monitoring in the maritime domain. This includes surveillance for combatting piracy and intentional unlawful acts (2) and activities in this area became a core task. The role of the Agency in supporting the maritime internal market (3) will continue. EMSA has always supported cooperation between the Member States and third countries (4), and with the entry into force of the revised Founding Regulation, EMSA's mandate in this area has been strengthened. Finally, considerable work will take place 'behind the scenes' to ensure that the existing systems run as efficiently as ever (5), and that users are given full support at every stage of the process when using EMSA services.

4.1 SUPPORTING MARITIME SAFETY

Maritime safety is the core business of EMSA, and remains, as ever, the key driver for developments to the operational services. In the section below, more detailed information can be found on some of the concrete activities which are expected to take place over the coming year which have a direct impact on maritime safety: the revision of Directive 2002/59/EC, improvements to SafeSeaNet and the Long Range Identification and Tracking (LRIT) systems, the entry into full service of the Integrated Maritime Data Environment (IMDatE), developments related to the Port State Control system THETIS, and the impact of decisions in international forums. It should be noted that the EMSA operated systems are increasingly evolving in such a way that information can be combined and integrated. Although the summary below indicates some of the specific changes in individual activity areas, it is only when the services are considered together that the role they have in supporting users to improve safety in European waters and for European vessels around the world becomes clear.

The ongoing dialogue with the maritime authorities in Member States and with the Commission will be maintained to support further operational use of the information in the systems and a more proactive and customized distribution of operational data. EMSA will promote the sharing of best practices for the exchange of information between Member States using the various systems, especially where the response to an accident or incident involves several EU Member States.

4.1.1 REVISION OF DIRECTIVE 2002/59/EC ESTABLISHING A COMMUNITY VESSEL TRAFFIC MONITORING AND INFORMATION SYSTEM

Directive 2002/59/EC, as amended, established 'a vessel traffic monitoring and information system with a view to enhancing the safety and efficiency of maritime traffic, improving the response of authorities to incidents, accidents or potentially dangerous situations at sea, including search and rescue operations, and contributing to a better prevention and detection of pollution by ships.'¹⁴ Consequently, EMSA has developed and maintains the central SafeSeaNet system, the European platform for maritime data exchange, linking together maritime authorities from across Europe (see section below).

However, the situation in European waters has evolved considerably over the past decade. Changes range from increased vessel traffic density and altered cargo patterns at sea, to more effective national and European capabilities for vessel tracking through the development of dedicated systems and procedures. Further changes are to be expected in coming years, as offshore oil platforms open, trade routes shift, and monitoring capabilities are extended through emerging technologies such as satellite Automatic Identification System (SAT-AIS). These developments, together with pilot projects with various interested parties (cross-national and cross-sectorial) and technological developments, provide the input for a revised Directive 2002/59/EC. The amended Directive will provide the framework for quality services to improve safety, and to support implementation of related legislation and policies for Union maritime monitoring in European waters and beyond. The potential threats in European waters have been changing, but so have the possibilities available to address them.

In 2013, an extensive impact assessment support study was undertaken evaluating impact and cost/benefit of different options for a revised Directive. Building on the results of the information gathered during visits to Member States, the Horizontal Analysis as well as on the analysis of historical information exchanged in the SafeSeaNet system, during 2014 EMSA will provide technical and operational support to the Commission throughout the legislative process of revising the Directive. In addition, electronic cargo (eManifest) requirements should be taken into account when revising Directive 2002/59/EC and during the further implementation of Directive 2010/65/EU. Consultation between EMSA and the Member States at technical level will also contribute to the process.

 $^{^{14}}$ Directive 2002/59/EC establishing a Community vessel traffic monitoring and information system, as amended by Directives 2009/17/EC and 2011/15/EU.

TOT POLY SERVICE AND A PRIOR A

The new SafeSeaNet user interface has received positive feedback for its improved performance and user friendliness.

4.1.2 SAFESEANET

SafeSeaNet is essentially a network of national systems in Member States linked through the central SafeSeaNet system, hosted in EMSA, which acts as a central nodal point. Most Member States transmit information via regional servers. About five million position reports and 10,000 notifications (information about ship calls, dangerous goods on board, and incidents) are exchanged daily through the SafeSeaNet system, linking the EU coastal States, Iceland and Norway. Landlocked EU States also have web access to the system as data requesters. In 2013, the SafeSeaNet Graphic User Interface was refurbished; improving the textual and graphic interfaces remains a continuous activity.

With ongoing technological developments and the implementation of the national single window and possibly the eManifest, the role of the SafeSeaNet system has been brought to a new level. While maritime vessel monitoring for safety purposes was the starting point, concrete steps are taken for an interconnected system of national authorities that will work in a harmonized manner to facilitate not only safety but also maritime transport and traffic; the system is moving towards the next generation Union maritime information and exchange system.

EMSA will continue to support the Commission in the High Level Steering Group. There will be considerable activity in 2014 regarding the capabilities of the SafeSeaNet system and further improvements in the quality of the service to meet changing operational needs of Member States. These will include:

a. Improved Incident Reporting

A solution that enables the distribution and updating of Incident Reports in SafeSeaNet via XML was implemented in the central SafeSeaNet system, and this functionality was used by some Member States on a voluntary basis during 2013. It is likely that others will also use this solution, continuing on a voluntary basis, in 2014.

The Incident Report guidelines will be updated in 2014 to reflect any new developments and Member State feedback.

b.Review of current reporting in SafeSeaNet from Mandatory Reporting System (MRS)

Mandatory Ship Reporting Systems (MRS) are established by governments, with the endorsement of the IMO, in areas of particular environmental or navigational concern. Vessels transiting through the area send MRS messages to nearby coastal stations. According to Directive 2002/59/EC as amended, the information received by coastal stations participating in a MRS should be exchanged through SafeSeaNet. During 2013, as agreed by the High Level Steering Group, EMSA set up a working group to propose improvements to MRS reporting through SafeSeaNet. These improvements will be developed and tested in 2014.

The SafeSeaNet working group will also draft the MRS guidelines aimed at clarifying MRS reporting through SafeSeaNet and the benefits for users, and respecting fully the relevant IMO resolutions.

c. Other activities

Considerable activity is expected in relation to developments and implementation in the context of the Reporting Formalities

Directive 2010/65/EU in particular as regards the electronic cargo (eManifest) requirements. This is discussed in more detail in Section 4.2. Supporting the internal market and the efficiency of maritime traffic and transport.

4.1.3 LONG RANGE IDENTIFICATION AND TRACKING (LRIT)

EMSA will continue operating and monitoring the European Long Range Identification and Tracking Cooperative Data Centre (EU LRIT CDC) which allows EU countries to comply with their flag state reporting obligations at International Maritime Organization (IMO) level. More than 800,000 position reports are currently exchanged in the EU LRIT CDC per month, between Member States, EFTA/EEA countries and Overseas Territories. Around 8,500 ships are registered within the EU LRIT CDC.

The Agency will continue to operate the permanent LRIT International Data Exchange (LRIT IDE). The International Data Exchange is a message handling service that facilitates the exchange of LRIT information between all Data Centres worldwide. Over 150,000 position reports per month are exchanged between the existing 64 LRIT Data Centres (serving 112 Contracting Governments) through the International Data Exchange. In its capacity as the hosting entity of the LRIT IDE, the Agency participates in the LRIT Operational Governance Body set up by the IMO.

The LRIT IDE system ensures that requests from Data Centres are cross-checked with the IMO based Data Distribution Plan to verify whether requesting Contracting Governments are entitled to receive information. It also verifies that LRIT ship position reports are correctly collected from and distributed to the relevant LRIT Data Centres. All transactions in the LRIT system are recorded and reported to the LRIT Coordinator, International Mobile Satellite Organization (IMSO), which audits the system on an annual basis.

During 2014, the focus will continue to be on improving a coordinated maintenance of all components of the EU LRIT CDC, including the provision of associated satellite communication services provided by the contracted Application Service Provider.

Necessary arrangements will also be made for the annual audit of the EU LRIT CDC and LRIT IDE performed by IMSO. This is a time consuming exercise with lots of communications and investigations from both the auditor and auditee.

By end of 2013, the invoicing and billing system will be integrated into the EU LRIT CDC making it easier to manage the system without further dependence on an external contractor. In 2014, EMSA will continue to invoice the Participating States of the EU LRIT CDC and other Data Centres, and will also verify invoices received from other Data Centres in order to be able to make the associated payments.

4.1.4 THE INTEGRATED MARITIME DATA ENVIRONMENT (IMDATE)

The Integrated Maritime Data Environment (IMDatE) can combine and process data from maritime applications operated by EMSA and other external sources to provide more comprehensive and configurable services to users, as well as supporting the relay of data between the applications themselves as required by various EU regulations (Council LRIT Resolutions, Directive 2002/59/EC as amended). Following approval of IMDatE project by the SafeSeaNet High Level Steering Group in 2012, the development of IMDatE was finalised in 2013, and during the year a number of projects were undertaken on a voluntary basis with interested Member States to test the capabilities of the system, assess the needs and requirements of users in likely use scenarios, and resolve any remaining technical issues.

The SafeSeaNet High Level Steering Group was regularly updated on progress made throughout the period of development of the IMDatE. This will continue as IMDatE offers operational services and effectively provides services to a number of other functions already.

In 2014, EMSA will capitalise on the experiences gained in 2013; IMDatE will reach maturity as a fully functioning flexible environment offering user-driven sustainable services on a longer-term basis to Member States. The new functionalities provided by IMDatE target users and functions who would benefit from being able to obtain an overall picture of maritime activity in their area of interest, combining information which would otherwise only be available through a range of different individual applications. This integrated data can be delivered via a user-friendly web interface or distributed automatically to authorised external systems according to individual user access rights. IMDatE is an added value project taking into account developments in information and communication technologies to extend and update the Union maritime information and exchange system with enhanced services. The integrated traffic picture can be used as a maritime picture layer supporting many different users exercising maritime related functions.

supporting many different users exercising maritime related functions.

The purchase and processing of optical satellite images will continue in 2014 as a feature of CleanSeaNet, mainly for emergency use, but also an available source of information for integrated services which may require this type of data. The Agency will explore the possibility of adding additional satellite sensors to the CleanSeaNet service, which would then be able to work with a wider range of satellites. For more details, please see Chapter 5.2.

Somalia Yemen

IMDatE offers a tailored maritime picture to the EU Naval Force to help reinforce their anti-piracy operations.

4.1.5 DEVELOPMENTS RELATED TO THETIS

EMSA has been charged – within its tasks in the field of Port State Control, as described in section 2.3 and 3.1 – with the management of the inspection regime system (THETIS) foreseen in the PSC Directive 2009/16/EC in cooperation with the Paris MoU.

The THETIS system supports the new Port State Control inspection regime for the EU and Paris MoU region, and at the same time provides the information system in support of the ro-ro ferry Directive 99/35/EC. Interfaces with the information systems of the EU Recognised Organisations ensure that these can comply with certain obligations laid down in Regulation (EC) No 391/2009.

One of the objectives of the system is to provide an automatic record of ships' calls. This feature will help Member States whilst planning and performing inspections and is therefore pivotal for the day-to-day operations. The provision of port call data is also used to measure compliance with the Member States' inspection obligations under the Directive on Port State Control. In this respect the role of SafeSeaNet for the proper functioning of the inspection regime is crucial.

THETIS serves as an information source to facilitate the Port State Control inspection in the broadest sense. Information on ships in the system is enriched with data from other sources such as from the databases of the Recognised Organisations and the IMO GISIS database. SafeSeaNet will continue to provide data to THETIS: using SafeSeaNet, information on vessel movements, such as 72 and 24-hour pre-arrival notification and the Actual Time of Arrival (ATA) and Departure (ATD) of vessels entering and leaving EU ports, is made available to Port State Control inspectors via THETIS. THETIS processes and matches all this information with historical PSC records to provide guidance for the selection and inspection of ships.

Enhancements in line with user requirements, the Directive and Paris MoU amendments will be planned and implemented. In 2013 the extension needed in support of the enforcement of the 2006 Maritime Labour Convention became operational. Based on the experience gained with the enforcement of the Convention itself and the feedback of users, the initial extension will be fine-tuned and upgraded further. Noting that the PSC Directive has been amended and requires EU measures in the area of Labour conditions, relevant changes will also be incorporated in THETIS. A module was also made available in 2013 in support of Directive 2009/20/EC on Insurance of shipowners for maritime claims and Regulation (EC) No 392/2009 on Liability of carriers of passengers in case of accidents at sea. This module will also be revised and upgraded following feedback from users.

4.1.6 SATELLITE AIS

The detection of AIS by satellite (SAT-AIS) is a valuable source of maritime information, bringing new perspectives to many entities engaged in the maritime domain, particularly to those that have an interest in monitoring maritime traffic, in conducting and providing maritime surveillance, safety and security services, border and fisheries control, environmental protection, and search and rescue. The monitoring of ships that are out of range of shore-based AIS stations can be beneficial in many ways, particularly in regions that are deemed to be sensitive areas for navigation or that have high priority in terms of environmental protection.

The provision of SAT-AIS is widely seen as a way of bridging the gaps in current maritime information provision, both by extending the reach of AIS, and by optimising other maritime information sources, for example by correlating



Satellite AIS offers new perspectives for maritime monitoring.

and/or fusing SAT-AIS data with terrestrial AIS and LRIT data. The potential of SAT-AIS has been recognised by the main international fora involved, the International Telecommunication Union (ITU) and the International Maritime Organization (IMO). Both these organisations emphasize the key role that SAT-AIS will play in supporting maritime safety, particularly through its potential to improve Search and Rescue (SAR) capabilities. They refer to 'Satellite monitoring of AIS' and 'Application of Specific Messages over AIS' as potential systems and technologies that might have a role in the review and modernization of the Global Maritime Distress and Safety System (GMDSS).

To meet the particular demands of stakeholders from the European Member States and European institutions, EMSA and the European Space Agency (ESA) have been collaborating to assess how best to ensure in future a European space-based AIS capability with global coverage through a European-based SAT-AIS initiative. The joint ESA-EMSA SAT-AIS programme contributes significantly to the operational use of satellite AIS data by governmental users of the European Union. The successful cooperation between the two Agencies on this initiative will continue in 2014. The Agency appreciates the efforts of ESA in supporting the development of SAT-AIS services, via EMSA, to EU Member States.

A limited amount of satellite AIS data is being purchased by EMSA in order to support pilot projects and services in need of such information. Through this procurement and by means of its SAT-AIS data processing service, EMSA is, for example, providing SAT-AIS data to EUNAVFOR and Frontex. This will continue in 2014 if requested and financially supported by the users (see section 4.2).

In 2014, cooperation will also continue with other Member States that have or that will be developing national SAT-AIS missions or programmes with the aim of creating an EU network of national SAT-AIS providers. EMSA has established a Collaborative Satellite-AIS Forum for the benefit Member States that either have a SAT-AIS national programme or are in the process of establishing one. Members can discuss issues of common interest and identify areas for cooperation. The forum currently comprises Denmark, Germany, and Norway, and Poland has expressed interest in joining. Through the use of national SAT-AIS programmes, EMSA aims to link national SAT-AIS mission/programmes with end users through EMSA's SAT-AIS data processing capability, providing SAT-AIS data services to Member States and institutional users free of charge.

4.1.7 RESPONDING TO DEVELOPMENTS IN INTERNATIONAL FORA IN RELATION TO ENAVIGATION AND SAR

During 2014, EMSA will also potentially be adapting the existing systems and supporting users to ensure that use is in line with developments in international fora.

Accidents and incidents are frequently caused by navigational problems. The IMO is developing a strategic vision for e-navigation, defined as 'the harmonized collection, integration, exchange, presentation and analysis of marine information

on board and ashore by electronic means to enhance berth-to-berth navigation and related services for safety and security at sea and protection of the marine environment'¹⁵. The concept is being developed by the Sub-Committee on Safety of Navigation (NAV), in cooperation with the Sub-Committees on Radiocommunications, Search and Rescue (COMSAR) and Standards of Training and Watchkeeping (STW). If this development advances, the possible role of LRIT in the eNavigation concept, not only for search and rescue but also for a broader range of maritime traffic purposes, may be defined more clearly. The IMO is also considering how SAT-AIS data might be incorporated in the eNavigation concept, especially in the context of SAR Communications.

4.2 MEASURES AGAINST PIRACY AND INTENTIONAL UNLAWFUL ACTS

The principal maritime applications and services that are provided to Member States' maritime safety and environment administrations also provide added value to actors in other maritime sectors such as fisheries, customs, law enforcement, border control and defence. A decision of the SafeSeaNet High Level Steering Group in 2010 allowed pilot access to SafeSeaNet for other than traditional maritime safety and environment purposes and to test cooperation and exchange of information with other functions in the maritime domain, as the developments and possibilities with the system grows. This is also linked to the planned revision or amendment of the VTMIS Directive and to the further development of SafeSeaNet as a platform which could be of benefit to other users and functions.

In 2013 the revision to the Founding Regulation mandated EMSA to facilitate cooperation between the Member States and the Commission by providing relevant data to 'facilitate measures against threats of piracy and of intentional unlawful acts'.¹⁶

The service provided to EUNAVFOR is based on a Technical Cooperation Agreement between EUNAVFOR and EMSA. The service integrates and fuses vessel traffic and satellite information with a range of information available from EUNAVFOR (vessel-related and risk information, details of piracy activity, vessel contact particulars, etc.) to produce an enhanced overview of maritime activity in a defined area of interest. This information is provided to EUNAVFOR through a dedicated user interface. In 2014, the service will continue to support EU anti-piracy efforts and adjustment or changes will be performed in accordance with end-user needs.

¹⁵ Maritime Safety Committee (MSC) 85/26/Add.1 annex 20, December 2008, available online: http://www.imo.org/MediaCentre/NewsMagazine/Documents/IMO-News-02-12-WEB_2.pdf

¹⁶ Regulation (EC) No 1406/2002 of the European Parliament and of the Council, as amended, Article 2(4)(b).



Using EMSA's integrated maritime data capabilities, the European Fisheries Control Agency (EFCA) and EMSA have been collaborating to develop a maritime monitoring service for monitoring fishing vessels, combining AIS information and vessel monitoring system (VMS) information. This cooperation will continue in 2014. EMSA provides the main operational ICT platform and relevant maritime vessel position data, while EFCA provides fishing vessel position data and campaign specific information (e.g. fishing areas, details of inspections) during operations. The data is combined and displayed in a user-friendly way on a nautical chart, available via a restricted web interface designed for EFCA's monitoring purposes. In addition, the service is also available to those national Fishery Monitoring Centres (FMC) which would benefit from an integrated maritime picture over their area of interest.

In order to avoid developing duplicate systems, FRONTEX makes use of the capabilities established by other EU agencies and has therefore approached EMSA to provide support to the border control data exchange network, EUROSUR, and to the maritime border control operations managed by FRONTEX. Support will be subject to existing access rights and procedures.

During 2014 there will be further discussions on user requirements in order to define and develop the services required. The required staff and resources will be financed by FRONTEX. The Agency will only provide the required services on the condition that additional financial means are received, in line with the "budget neutral" approach outlined since 2012.

Cooperation, similar to the support given to EFCA and Frontex, may be developed with other law enforcement agencies such as EUROPOL and Maritime Analysis and Operation Centre – Narcotics (MAOC-N). MAOC-N's activities are focused on the monitoring of vessels suspected of narcotics trafficking in the Atlantic. Some ad hoc discussions and testing of operational data has taken place: MAOC-N was granted access to SafeSeaNet at the end of 2012, and during 2013 options for cooperation with EMSA were discussed.

Additional costs, if any, as part of longer-term cooperation for "other purposes" will have to be borne by the requesting organisations or covered by additional resources, in order to ensure a "budget neutral" impact on the Agency.



EMSA provides support in responding to rising levels of piracy and armed robbery.

4.3 SUPPORTING THE INTERNAL MARKET AND THE EFFICIENCY OF MARITIME TRAFFIC AND TRANSPORT

Over recent years, there has been a growth in the demand for efficient processes to facilitate maritime transport logistics in Europe and to support the internal market. Under the revised Founding Regulation, EMSA is mandated to 'contribute to the overall efficiency of maritime traffic and maritime transport... so as to facilitate the establishment of a European maritime transport space without barriers.' EMSA, through the Agency's existing maritime information systems, and through development of dedicated services to the relevant communities, can play a role in supporting developments in this area.

One of the biggest challenges since 2012 has been to support the Commission and Member States, directly and via technical projects ¹⁸, to implement in an harmonised and coordinated manner the Reporting Formalities Directive (Directive 2010/65/EU). In 2014 the new version of SafeSeaNet, encompassing such requirements and linked to the national systems of the Member States (National Single Windows), will be developed and tested. Other activities in the area of maritime transport and the internal market which will be ongoing during the year include the new Blue Belt framework, the eManifest tool, and mobile solutions.

4.3.1 REPORTING FORMALITIES DIRECTIVE 2010/65/EU

In line with the revision of the Founding Regulation, EMSA is undertaking additional tasks in relation to the implementation of the Reporting Formalities Directive 2010/65/EU.¹⁹ The Directive aims at the simplification and harmonisation of the reporting formalities for ships by making the electronic transmission of information standard.

EMSA's involvement to date, and continued involvement in 2014, relates to:

a. Adapting the SafeSeaNet interface functionalities and business rules

The work carried out in 2013 concluded that two of the messages reported to the national single window of the Member States (waste and security notifications) need to be exchanged through the central SafeSeaNet system. This will require updating of the technical documentation related to the operation of SafeSeaNet. Moreover, further work may be required in 2014 if it is agreed that SafeSeaNet is to be used for the exchange of the eManifest (electronic cargo information) between Member States. The technical development and implementation of the upgraded SafeSeaNet will take place during 2014.

¹⁷ Communication and action plan of 21 January 2009 with a view to establishing a European maritime transport space without barriers (COM(2009)10 final). Regulation (EC) No 1406/2002 of the European Parliament and of the Council, as amended, Article 1.3.

¹⁸ E.g. The IMP Project 'Evolution of SafeSeaNet' (see further below)

¹⁹ Directive 2010/65/EU [20 October 2010] of the European Parliament and of the Council on reporting formalities for ships arriving in and/or departing from ports of the Member States.

b. Supporting Member States in the development of national single windows

The purpose of a national single window is to provide a single interface at national level for mandatory reporting by ships arriving in European ports, to reduce duplication, and to overcome inefficiencies in mandatory reporting. In cooperation with the Commission and Member States, and based on functional and technical specifications agreed in 2013, EMSA will continue in 2014 to work, where possible, in liaison with the AnNA TEN-T project to finalise the guidelines for the interface between the shipping industry and the national single window, including mandatory and optional functionalities and a messaging reference guide. It should be noted that the information reported to the national single window is much broader in scope than the information interfaced with the central SafeSeaNet application and achieving a harmonised solution is a complex task.

c. Supporting the Commission during the meetings of the "Expert Group on Maritime Administrative Simplification and Electronic Information Services" (Ems Group).

The Ems Group has been set up in order to develop specifications and services for electronic data exchange and single windows for the EU Maritime transport, and to liaise with national stakeholders. The group coordinates the implementation of Reporting Formalities Directive as specified under Article 3 of the Directive. EMSA prepares most of the documentation presented during the meetings.

EMSA provides the Secretariat and has assisted the Commission by leading the sub-groups which have been established by the Ems Group to draft the national single window business rules related to the transmission, handling and distribution of the notifications identified in the Annex of Directive 2010/65/EU. EMSA also drafted the harmonisation of these business rules. This process included coordination with non-maritime authorities such as border control, customs and health. Open issues remain in relation to the definition of customs business rules and the transmission of the eManifest.

d. The project regarding the future evolution of SafeSeaNet

Following the involvement of the Agencies, including EMSA, in the context of the Common Information Sharing Environment (CISE) Technical Advisory Group (TAG) and in the context of the Integrated Maritime Policy (IMP) work programme, funds were allocated to the Agency for assessing available options for the future evolution of SafeSeaNet²⁰. Work was launched in 2013 and will be finalised in 2014. The objectives of the project are to evaluate, in line with policy commitments (e.g. the Commission Communication on Maritime Transport until 2018 and the 2009 Communication 'Towards integration of maritime surveillance'), the further development of SafeSeaNet (including IMDatE) as a platform which could be of benefit to other users/functions and associated authorities (e.g. customs, border control, fisheries). The project will also assess how to extend the use of SafeSeaNet, supporting cross-sectoral data exchange in the context of a Common Information Sharing Environment concept.



The technical demonstration included in the project foresees the simulation of a single window for reporting formalities and the exchange of the relevant information using SafeSeaNet, based on Directive 2010/65/EU. Five Member States (Romania, Bulgaria, Greece, Italy and Malta) have agreed to host a prototype, while Norway will participate through development of a parallel and aligned national single window based on their existing platform. The other Member States may participate by testing a common prototype hosted by EMSA. In 2014, the prototype may be improved, based on the results of the operational tests and of the technical analysis carried out during 2013, to develop additional functionalities.

e. Exploring synergies with other EU funded projects

EMSA has also carried out a number of meetings with consortia who are benefitting from EU funding in respect of projects related to the establishment of single windows in the Member States. These meetings allowed EMSA to get acquainted with the various initiatives being carried out, and be in a better position to assist the Commission and the Member States. Subject to the resources available, the Agency may continue such involvement during 2014.

4.3.2 BLUE BELT

The objective of Blue Belt is to create a genuine internal market for maritime transport. The Blue Belt pilot project, managed by EMSA between 2010-2012, provided customs authorities with vessel notification reports (containing information on current and previous voyages, expected or actual arrival and departure times, previous and next port of call, and other pertinent voyage information). The value of this project was recognised by the Commission as highlighted in its recent Communication Blue Belt, a Single Transport Area for Shipping (COM(2013)510 final). This communication emphasises that it is important to make use of existing IT systems, and that these should be interoperable to allow the most efficient use of information.

Blue Belt is mentioned in the Single Market Act II as a contributing factor to the action on establishing 'a true Single Market for maritime transport by no longer subjecting EU goods transported between EU seaports to administrative and customs formalities that apply to goods arriving from overseas ports.'²¹ EMSA is participating in the discussions related to the establishment of the package of legislative and non-legislative measures that are required for the implementation of the Blue Belt environment.²²

 $^{^{21}}$ Communication COM(2012) 573, Single Market Act II: Together for new growth (October 2012)

²² Ancillary task, performed since 2011 as a pilot project.

One of the measures being considered is the harmonised electronic cargo manifest (eManifest). SafeSeaNet is seen as an efficient system for monitoring ships calling in European Union ports and as one of the options for the exchange of the eManifest between Member States. Based on the final decision of the Commission and the Member States, the Agency, subject to the provision of resources, will work on assessing what is required for setting-up and running a permanent Blue Belt service. It is envisaged that the implementation of the Blue Belt environment will coincide with the implementation of Directive 2010/65/EU on 1 June 2015.

4.3.3 eMARITIME INITIATIVE

The Commission has announced a broader concept to make the communication between maritime transport actors more efficient by making optimal use of electronic tools in a common harmonised framework, the so called eMaritime initiative. It is envisaged by the Commission that EMSA should be engaged in the process of developing the concept. This involvement is seen as a next step in order to use the specific expertise acquired in the context of SafeSeaNet, Reporting Formalities Directive, and the Blue Belt pilot project.

4.3.4 MOBILE DEVICES

During 2013, EMSA undertook an initial evaluation of the benefits of making the Agency's systems more user-friendly by providing information in a way which is accessible through different interfaces. The Agency identified various options for making maritime data from the in-house systems, and related information, available in a format which is easy to access from mobile devices (tablets, smartphones, etc.).

This type of access will be especially valuable to those maritime authorities for whom mobility and multi-locational working is a fundamental aspect of their daily functions. Current users of the SafeSeaNet User Web Interface who would benefit from increased mobility include port users, such as maritime police and customs inspectors, and coastguards when out on patrol. In 2014, concrete actions will be taken to implement some of the solutions agreed through exploratory pilot projects with users on a voluntary basis. Particular attention will be given to issues of data security and access.

4.4 COOPERATION WITH THIRD COUNTRIES

Given that responsibilities in the area of maritime safety and pollution prevention are shared between littoral states bordering the same seas, measures for attaining European objectives in this area are more likely to be successful if effective cooperation with other countries can be established. Over a number of years EMSA has, at the request of the Commission, been developing project-based bi-lateral cooperation with interested third countries, as well as engaging in activities with European Neighbourhood Policy (ENP) countries around the Black Sea and the Mediterranean²³. These activities contribute also to the sea basin strategies adopted by the Commission.

²³ For example, the SAFEMED I and SAFEMED II projects, the 'Environmental Monitoring of the Black Sea Basin: Monitoring and Information Systems for Reducing Oil Pollution: MONINFO' programme. See relevant EMSA Annual Reports for more details.



Making maritime data mobile.

The role of the Agency in this area was extended, and the Founding Regulation specifies that the Agency may, upon the request of the Commission:

'...provide technical assistance, including the organisation of relevant training activities (...) to European Neighbourhood partner countries and to countries taking part in the Paris Memorandum of Understanding on Port State Control.

The Agency may also provide operational assistance in case of pollution caused by ships as well as marine pollution caused by oil and gas installations affecting those third countries sharing a regional sea basin with the Union $(...)^{r24}$

Regional use of vessel traffic monitoring systems is being explored with neighbouring countries. Involvement in the EU-Russian dialogue framework, the cooperation with Morocco, and the SAFEMED project for the Mediterranean, will continue to shape EMSA's collaboration with neighbouring countries in 2014, in close cooperation with the Commission. A dedicated pilot project between Morocco, Italy, Spain, the UK, Portugal and France, is expected to be launched in 2014. The scope is to exchange AIS, pre-arrival, and Hazmat information between the participating countries, for the sea area of mutual interest, using SafeSeaNet.

Cooperation with European Neighbourhood Policy countries will depend upon the resources made available to the Agency under dedicated EU programmes: for example, the SAFEMED Projects, focusing on maritime safety and security in the Mediterranean, and the European Neighbourhood and Partnership Instrument (ENPI) Programmes for the Prevention Preparedness and Response to Natural and Man-Made Disasters.

4.5 ENSURING PERFORMANCE

Ensuring a high level of availability and performance of the existing maritime information systems (Central SafeSeaNet, LRIT Cooperative Data Centre, LRIT International Data Exchange, THETIS, and CleanSeaNet), including quality of data, is a priority for EMSA. As in previous years, the SafeSeaNet system will serve over 2,000 data providers and requesters across the EU. The EU LRIT CDC and CleanSeaNet provide a service to over 600 users each. The LRIT IDE provides services to more than 60 LRIT Data Centres worldwide. Of the 1,600 EU and Paris MoU authorised THETIS users, 600 are expected to use the service regularly for their core business. The general public will have access to an on-line facility providing a selection of real-time information from THETIS. The daily operation and monitoring of each system, implementation of improvements, and provision of user support is done mainly through the first-line helpdesk, the Maritime Support Services.

4.5.1 MARITIME SUPPORT SERVICES (MSS)

An operational and technical helpdesk is available at EMSA to serve the Commission and Member State users for all the operational services.

²⁴ Regulation (EC) No 1406/2002 of the European Parliament and of the Council, as amended, Article 2.5

The Maritime Support Services (MSS) helpdesk offers continuous (24/7) technical support in order to:

- ▶ oversee the availability and performance of the EMSA operational maritime systems in accordance with the very strict performance standards agreed with the users or set out by the system (i.e. LRIT). Activities include incident and problem management, user access assistance, emergency calls, technical support for testing and certifying security of connections between systems hosted in EMSA, in Member States or in contractor's premises;
- ensure continuity of dataflow by data providers, contact them if this is interrupted, and verify and report on the quality of the data in the systems.

The MSS is also in charge of daily maintenance of ship watch reference lists (banned ships, single hull tankers, location codes, reference ship identifiers, contacts or responsible authorities for each system in Member States, etc.).

Finally, the MSS acts as a single point of contact in EMSA:

- ▶ in case of maritime emergencies, such as pollution emergencies (or during exercises) for mobilisation of EMSA operational services (vessels, CleanSeaNet monitoring, experts), and for alerting Member States authorities of potential oil spills;
- ▶ for responding to urgent requests for information by the European Commission or the vessel traffic monitoring (VTMIS) community in Member States about ongoing accidents or incidents at sea.

A helpdesk is available to assist Member State users with any problems or questions linked to THETIS and the inspection regime. In 2014, EMSA will continue to monitor the implementation of the inspection system through THETIS and the quality of the service provided to Member States.

4.5.2 SUPPORTING ACTIVITIES

EMSA undertakes a range of activities to ensure that services are delivered as expected and fully utilised. This includes agreed upgrades to the systems themselves, technical assistance to Member States and the Commission, training and exercises, production of documents, and organisation of regular user feedback forums, amongst other activities.

Specific and regular training and exercises in the use of SafeSeaNet, LRIT and CleanSeaNet for duty officers and experts from the participating States will be provided. These trainings and exercises, including training at Member States premises, will aim at improving the knowledge and understanding of the systems, and will highlight the combined operational support these tools can provide in emergency situations. Training may be offered to all the potential users in Member States (vessel traffic services, maritime rescue coordination centres, maritime administrations, pollution response, etc.). Training will also



Learning the ropes - regular training offered to potential users of SafeSeaNet, LRIT and CleanSeaNet.

continue to be offered to representatives of all Member States of the Paris Memorandum of Understanding to ensure proper implementation of the new port State control regime and proper functioning of THETIS at all levels (local, national, European, and Paris MoU).

With regard to SafeSeaNet, and under the guidance of the High Level Steering Group, a number of specific system developments are also foreseen for 2014:

a. Ship database

In 2014, the developments for the exchange of reference data for vessel identification between the SafeSeaNet central application and the Member States should be implemented and tested as agreed by the Vessel Database working group in early 2013. EMSA will endeavour to improve the quality of the SafeSeaNet vessel reference data (based on data from commercial ship databases as well as in-house data, e.g., the LRIT ship database) for which identification information – the name, IMO number, call sign, and MMSI number – has been confirmed as consistent and correct.

b. Hazmat database


EMSA with the support of the SafeSeaNet group (including representatives of industry) will provide assistance to Member State national authorities in 2014 by developing and maintaining a hazardous materials (Hazmat) reference database at central level. This will contain information on product types for which notifications are required under Directive 2002/59/EC. Moreover, EMSA, in cooperation with the SafeSeaNet group will draft the Hazmat guidelines in 2014 (covering what, when, how and to whom to report in SafeSeaNet).

c. Shore-based Traffic Monitoring and Information Database (STMID)

Member States should communicate the contacts of the authorities to which the notifications required by Directive 2002/59/EC must be made, as well as information about national shore-based stations. They should also publish the names and contact addresses of the authorities appointed for receiving and handling alerts regarding ships in need of assistance or accommodation in a place of refuge. Based on the approval of the SafeSeaNet High Level Steering Group 9 (Brussels 19 June 2013), in 2014 EMSA will re-activate the Shore-based Traffic Monitoring and Information Database (STMID), initially developed in 2006; the information mentioned above can then be gathered in the database, and displayed through the central SafeSeaNet web interface.

Chapter 5

Pollution preparedness, detection and response





INTRODUCTION

The Agency has been tasked to provide additional support to "top-up" the capacities of Member States to respond to marine pollution, and specifically pollution by mineral oil and hazardous and noxious substances (HNS). Activities are implemented through three themes: 1) Operational support, 2) Cooperation and Coordination, and 3) Information. These were initially identified in the Agency's Action Plans for Oil²⁵ and HNS²⁶ Marine Pollution Preparedness and Response. These Plans are updated and integrated within the annual work programmes.

The 2013 revision of the Agency's Founding Regulation broadened the pollution response tasks to provide additional means to respond not only to pollution originating from ships, but also that caused by offshore oil and gas installations, without prejudice to the responsibilities of coastal States and possible cooperation between Member States. For setting-up the framework to implement this task, a separate (third) Action Plan has been drafted for the consideration of the Administrative Board. For the work to be carried out by the Agency in 2014, both this Work Programme and the Action Plan are relevant. After 2014, any update of the Action Plan for response to marine pollution from oil and gas installations will be integrated in the Annual Work Programme.

Under the theme of Operational Support the Agency offers three main services, available upon request, to coastal States – including EU Member States, coastal EFTA/EEA Contracting Parties, coastal EU Candidate/Acceding Countries, and third countries sharing a regional sea basin with the Union – and the Commission, namely:

- ▶ With respect to accidental oil spills, the Agency has established an oil spill response capacity around Europe, consisting mainly of Stand-by Oil Spill Response Vessels, to support the pollution response mechanisms of affected coastal States. Further details are provided in Section 5.1.
- ▶ For detecting illegal oil discharges, identification of polluters, and monitoring of accidental spills, the Agency provides a European oil spill monitoring and vessel detection service (CleanSeaNet) based on the analysis of satellite radar images. Competent authorities in coastal States receive near real time alerts on potential oil spills detected in their area of interest. Further details are provided in Section 5.2.

 $^{^{25}}$ EMSA's Action Plan for Oil Pollution Preparedness and Response as adopted by the Agency's Administrative Board in October 2004. It can be downloaded from the EMSA website: www.emsa.europa.eu

 $^{^{26}}$ EMSA's Action Plan for HNS Pollution Preparedness and Response as adopted by the Agency's Administrative Board in June 2007. It can be downloaded from the EMSA website: www.emsa.europa.eu

▶ Pollution response expertise and support tools to provide operational and technical assistance for oil and HNS incidents. This includes access to the Marine Intervention in Chemical Emergencies Network (MAR-ICE Network) which is part of the Agency's activities to address "chemical spills", i.e. releases of HNS into the marine environment. MAR-ICE is complemented by the EMSA software tool MAR-CIS (MARine Chemical Information Sheets), which can be used as a first source of information following an incident, or the threat thereof. Furthermore, DUET, EMSA's oil spill dispersant use software tool is also available to facilitate contingency planning. Further details are provided in Section 5.3 and 5.4.


To obtain emergency support from EMSA in the field of the abovementioned services, the Maritime Support Services (MSS) 24-hour Helpdesk can be contacted. A case for emergency support would be a substantial oil spill for which the Stand-by Oil Spill Response Vessels contracted by EMSA, pollution response expertise, and/or additional satellite images could be requested. Emergency requests should be channelled through the Emergency Response Coordination Centre (ERCC) of the European Commission.²⁷

Under the themes of Cooperation and Coordination, and Information (Section 5.3 and 5.4), the main activities of the Agency can be identified as:

- ▶ Supporting the Commission/European Union's participation in the relevant mechanisms for cooperation with the Regional Agreements²⁸ and other relevant international fora.
- ▶ Providing an EU forum to address preparedness for and response to accidental and deliberate pollution from ships through the Consultative Technical Group for Marine Pollution Preparedness and Response (CTG MPPR). It is composed of pollution response experts from all coastal States, the main European Regional Agreements and the Commission. Within the associated Rolling Work Programme, priority actions are identified and specific projects implemented addressing marine pollution preparedness and response issues;
- ▶ Following the extension of EMSA's mandate in the field of pollution preparedness and response to pollution from offshore installations, an amendment to the current CTG MPPR Rules of Procedure will be considered in order to align the CTG MPPR's scope of work to the Agency's mandate.

²⁷ The Emergency Response Coordination Centre (ERCC) is the operational centre for the EU Civil Protection Mechanism, to be activated during major disasters. The ERCC is accessible 24 hours a day and is managed and operated by DG Humanitarian Aid & Civil Protection (DG ECHO) of the European Commission.

 $^{^{28}}$ 'Regional Agreements' refer to the agreements signed by countries around a particular sea area to, among other activities, plan for pollution preparedness and coordinate responses in case of a large-scale marine pollution incident.



EMSA can top up Member State capabilities in the event of an oil spill at sea.

5.1 EMSA OIL SPILL RESPONSE CAPABILITIES

In order to respond efficiently to the broadened pollution response task, the Agency has reviewed and modified its strategy to take into account the Action Plan for marine pollution from oil and gas installations.

In terms of response vessels and equipment, in 2014 the Agency will provide the following resources and services:

- ▶ Network of Stand-by Oil Spill Response Vessels, including utilisation of existing equipment;
- Limited dispersant capability.

The existing contracts for stand-by oil spill recovery services were initially designed to ensure the availability and adequacy of additional capacities to respond to oil pollution caused by ships. Following the extension of the Agency's mandate to respond to oil pollution from oil and gas installations, the contractual arrangements for Stand-by Oil Spill Response Vessels need to be adapted. More specifically, the maximum duration of the oil recovery services has to be extended and the certification of the contracted vessels and/or their equipment for the recovery of products with a flashpoint below 60°C shall be considered.

5.1.1 NETWORK OF STAND-BY OIL SPILL RESPONSE VESSELS

A key task for the Agency is to make available additional at-sea oil recovery resources to assist coastal States in responding to large scale incidents such as the Ekofisk B Platform (1977, North Sea), Erika (1999, France), and Prestige (2002, Spain). The Network of Stand-by Oil Spill Response Vessels has been gradually built up and maintained since 2005 through annual procurement procedures and the ongoing management of the associated contracts.

These pollution response vessels are a "European tier" to provide assistance to coastal States. Following a request for assistance from an affected State channelled via the Emergency Response Coordination Centre (ERCC), the Agency can provide at-sea oil recovery services through its Network of Standby Oil Spill Response Vessels and equipment stockpiles.

Prior to the 2013 revision of EMSA's Founding Regulation, the Agency provided "top-up" services based on careful analysis of the transport and cargo flow (as described in the MAF Mid-term Report²⁹), and on the availability of coastal States' resources to deal with major oil spills (response vessels with over 1000 m³ recovery capacity³0), in order to avoid unjustified overlapping of response resources.

 $^{^{29}}$ In accordance with the Regulation on the Multi-annual Funding of the Agency's pollution preparedness and response activities, a Mid-term Report was submitted to the European Parliament and the Council in 2011 by the Commission on the basis of information provided by the Agency.

 $^{^{\}rm 30}$ EMSA Inventory of EU Member States Oil Pollution Response Vessels, available on EMSA's website: www.emsa.europa.eu

Following the revision of the Founding Regulation to include response to marine pollution caused by oil and gas installations and to support third countries sharing a regional sea basin with the Union, the Agency has considered these additional risks from 2013 onward.

The map below shows the projected geographical distribution of the EMSA Stand-by Oil Spill Response Vessels mid 2014.



Expected distribution of EMSA and Member States' Oil Spill Response Vessels mid 2014

In case of an incident, and following a request for assistance by the affected coastal State, the EMSA vessels will:

- be put under the operational command of the affected State;
- be provided in a cost efficient manner;
- utilise "state-of-the-art" at-sea oil recovery technology.

By the end of 2014, and subject to the successful implementation of contracts awarded in 2013, 18 fully equipped vessels will be under contract with the Agency. The Network allows for the simultaneous mobilisation of all contracted vessels. The average storage capacity of the individual vessels is expected to be in the region of 3,500 m³. In line with the Agency's objective of providing a "reserve for disasters", the vessels are significantly larger than those typically operated by Member States.



The *Brezzamare* operates in the Western Mediterranean Sea and has a storage capacity of 3,348 m^{3.}

The expected renewal in 2013 of the vessel contract in the Channel did not occur. A procurement procedure was therefore launched in 2013 to replace response capacity in the area, but was not successful. A new vessel tender will be launched again in 2014, and if successful a contract should be signed before the end of the year.

In December 2014, the contracts in the Atlantic Coast with the vessel *Ria de Vigo* and in the Northern Black Sea with the vessel *GSP Orion* will expire and cannot be renewed. In order to keep the existing response capacity, it is planned to launch a procurement procedure to cover these two areas. It is expected that new contracts for these areas will be signed in 2014, replacing the expired contracts.

In mid-2015, the contract for the southern North Sea will expire. To avoid service discontinuity, and to have efficiency gains, it is planned to include this area in the same procurement procedure as the Atlantic Coast and Northern Black Sea.

In terms of contract renewals, the contract for the East Mediterranean Sea with the vessel *Alexandria* will expire in March 2015, with the possibility to be extended for four additional years. Preparatory work to assess the possibility of renewal will be done towards the end of 2014.

The following table summarises the vessels procurement procedure planned for 2014:

Geographical Area	Budgetary Year for Commitment	Justification
Northern Black Sea	2014	Contract expiration in December 2014 (GSP Orion)
Atlantic Coast	2014	Contract expiration in December 2014 (<i>Ria de Vigo</i>)
Channel and North Sea	2015	Procurement to be launched in 2014. Contract expired April 2013 for the Channel. Contract expiration mid-2015 for the North Sea

On the basis of successful procurement procedures concluded at the end of 2013, the expiry dates of the vessel contracts from 2014 onwards are shown in the table overleaf.

As and when contracts expire in future years, the contractual arrangements for Stand-by Oil Spill Response Vessels, including distribution and coverage, will be reviewed and if necessary adapted to take into account the Agency's mandate to respond to oil pollution from oil and gas installations.

Geographical Area	Vessel	Contractor	Contract signature	Contract renewal	Expiry date
Aegean Sea	Aktea OSRV Aegis I (back-up)	Environmental Protection Engineering	2007	2011	Feb -14
Atlantic Coast	Mersey Fisher, Galway Fisher, Forth Fisher	James Fisher Everard	2007	2011	Apr -14
Bay of Biscay	Ria de Vigo	Remolcadores Nosa Terra	2008	2011	Dec -14
Black Sea	GSP Orion	Group Servicii Petroliere	2008	2011	Dec -14
Eastern Mediterranean	Alexandria	Petronav	2010	Possible renewal for additional 4-year period	May -15
North Sea	Interballast 3, DC Vlaanderen 3000	DC Industrial	2008	2012	Jun -15
Western Mediterranean Sea	Monte Anaga	Naviera Altube	2011	Possible renewal for additional 4-year period	Mar -16
Northern Baltic Sea	Kontio	Arctia Icebreaking	2009	2013	Apr -16
Southern Baltic Sea	OW Copenhagen	OW Tankers	2011	Possible renewal for additional 4-year period	Apr -16
Central Mediterranean Sea	Balluta Bay	Tankship Management	2011	Possible renewal for additional 4-year period	May -16
Black Sea	Enterprise	Bon Marine International	2011	Possible renewal for additional 4-year period	Sep -16
Bay of Biscay	Monte Arucas	Compania de Remolcadores Ibaizabal	2012	Possible renewal for additional 4-year period	Apr -17
Central Mediterranean Sea	Santa Maria	SL Ship Management	2012	Possible renewal for additional 4-year period	Jun -17
Southern Atlantic Coast	Bahia Tres	Mureloil	2012	Possible renewal for additional 4-year period	Jul -17
Western Mediterranean Sea	Brezzamare	Ciane (lead) & Ottavio Novella	2013	Possible renewal for additional 4-year period	Apr -16
Northern North Sea	Mersey Fisher Thames Fisher	James Fisher Everard	2013	Possible renewal for additional 4-year period	Expected: 2018
Atlantic North	Forth Fisher Galway Fisher	James Fisher Everard	2013	Possible renewal for additional 4-year period	Expected: 2018
Aegean Sea (Eastern Mediterranean Sea)	Aktea OSRV Aegis (back-up)	Environmental Protection Engineering	2013	Possible renewal for additional 4-year period	Expected: 2018
Adriatic Sea	Marisa N	RTI Castalia Giuliana Bunkeraggi	2013	Possible renewal for additional 4-year period	Expected: 2018



There are more than 1,000 offshore installations in Europe, most of which are concentrated in the North Sea.

5.1.2 ADDITIONAL OIL SPILL RESPONSE CAPABILITIES

From 2014, the extension of the pollution response activities to cover oil and gas installations will be phased-in in accordance with the next Multi-Annual Funding envelope and the Action Plan for response to marine pollution from oil and gas installations as approved by the Administrative Board.

In addition to the pollution response techniques employed by the Agency to date, the use of modern oil dispersants will be offered as a response option to coastal States in case of well blow-outs or other accidents originating from oil and gas installations. Before the Deepwater Horizon incident in 2010, the primary purpose of dispersant applications was to remove the oil and disperse it into the water column to reduce shoreline impacts and also mitigate the impact on seabirds, marine mammals and turtles. During the prolonged well blowout of the Deepwater Horizon incident, the levels of Volatile Organic Compounds (VOC) in the atmosphere exceeded health and safety limits for response personnel onboard of the response vessels at the site of the incident. Dispersants were applied in order to reduce the VOC levels and thereby ensure the safe continuation of surface operations, which might otherwise have had to be stopped. An integrated spill response approach taking into account all relevant environmental and health and safety considerations and adapted to the particularities of offshore spills, using a variety of techniques, will better address the need to respond to such incidents.

In 2013, EMSA reviewed national and regional policies regarding dispersant use, dispersant stockpiles and the availability of dispersant applications systems (spraying systems on aircraft and vessels). In summary, one country (UK) considers dispersants as the primary response option, their use is prohibited in two countries (Bulgaria and Romania), and all other EU Member States allow dispersants as a second or last response option. Accordingly, EMSA is planning to add a limited amount of dispersants to its portfolio of antipollution tools taking into account regional and national policies and as a complementary part of national contingency plans, thus ensuring proper coordination and training on integrated response methods. Unless requested otherwise, this extension will not take place in the Black Sea and Baltic Sea. For the Black Sea the national policies of Bulgaria and Romania do not allow for the usage of dispersants. For the Baltic Sea there is no direct need, as there are no substantial offshore exploration activities ongoing and the Helcom approach is not in favour of dispersants usage in the waters of the Baltic Sea. In any case, the actual use of dispersants can only take place at the explicit request of the affected coastal State and like all response capabilities the application of dispersant usage will take place under the command and control of the affected State as part of the coordinated response operations.

It is intended that dispersants and/or spraying systems will be placed at a few selected depots already associated with the Network of Response Vessels. The Agency will explore opportunities to procure aerial arrangements.

5.1.3 RECOVERY OF COSTS FROM THE USE OF THE EMSA NETWORK

In 2013, the Administrative Board considered the guidelines for the mobilisation of EMSA response vessels and equipment to a responsible party. The guidelines, which were provisionally adopted for application to incidents within EU waters, outlined the conditions under which the EMSA Network of Stand-by Oil Spill Response Vessels and associated specialised equipment items could be made available to a responsible party (e.g. company) for a ship or an oil and gas installation polluting or threatening to pollute. These included the financial conditions and particularly the methodology for calculating daily rates for covering the full costs financed from the Agency's budget for establishing and maintaining the Network.

The document will be finetuned in early 2014. If approved by the Administrative Board, EMSA will develop a 'daily rates' list for each EMSA contracted vessel and specialised equipment item.

5.1.4 DRILLS AND EXERCISES

Ensuring continuous high availability and performance of the contracted service remains an important activity. The service level of the Network will be maintained through an extensive programme of drills and exercises. In principle, each arrangement (vessel) undertakes four drills per year in conjunction with participation in different types of exercises such as desk-top notification exercises or international at-sea exercises organised by a Member State and/or under the umbrella of a Regional Agreement, e.g. HELCOM.

The number of drills and exercises, along with the evolution of the Network, has been continually increasing between 2006 and 2013. In 2014 it is expected that 68 drills will be conducted by EMSA contracted vessels. These will include regular training drills as well as acceptance drills for new vessels and improvement projects.

At-sea operational exercises in particular greatly assist the integration of EMSA's resources within the response mechanisms of Member States, improving the necessary coordination and cooperation of the EMSA vessels with the coastal State response units. In 2014, it is projected that EMSA Stand-by Oil Spill Response Vessels will participate in ten operational at-sea exercises, subject to budget availability, covering all the sea areas of the European Union. Some of these exercises, in addition to addressing ship-sourced pollution, will be designed to improve cooperation with stakeholders involved in operating oil and gas installations.

The Agency will systematically analyse the results of these drills and exercises and use the outcome as input for the continuous improvement of the service provided to coastal States.



Regular drills and exercises ensure EMSA's contracted vessels can be rapidly deployed for effective oil pollution response.



Monte Anaga oil tanker gets upgrade with new high capacity skimmer.

5.1.5 REPLACEMENT OF AGING EQUIPMENT

The equipment purchased in the early phase of the EMSA vessel contracts (2005-2006) is aging and showing signs of deterioration. In order to maintain the response capability of the network, replacement of equipment needs to be considered. It is equally important to strive for continuous innovation and improvement of the performance of the Network of Stand-by Oil Spill Response Vessels.

Based on a technical and financial feasibility review and taking into account technical developments and innovations, a procurement process will be launched in 2014 to replace outdated equipment. This is necessary in order to maintain the response capacity of the Network.

5.1.6 VESSEL USER GROUP

Another activity for 2014 will be the continuation of the work of the Vessel User Group, established in 2011 and composed of technical representatives of EU Member States, coastal EFTA/EEA Contracting Parties, coastal EU Candidate/Acceding Countries, and the European Commission. The aim of this User Group is to serve as a platform to strengthen the existing communication among the end users of the Stand-by Oil Spill Response Vessel Network and to facilitate the exchange of best practices.

5.2 CLEANSEANET: EU SATELLITE OIL SPILL MONITORING SERVICE AND ILLEGAL DISCHARGES

EMSA has been tasked³¹ to 'work with the Member States in developing technical solutions and providing technical assistance in actions such as tracing discharges by satellite monitoring and surveillance.' This is done through the CleanSeaNet service, an oil spill monitoring and vessel detection service available to EU Member States, candidate countries and EFTA/EEA States (hereafter referred to as coastal States). The CleanSeaNet service, which serves approximately 400 users within 100 different organisations and administrations of the coastal States, provides a variety of products, ranging from analysed satellite radar imagery to vessel detection, dedicated oil spill alerts (via email and phone) and optional spill modelling.

The operational assistance provided by EMSA is twofold:

- ▶ Identifying and tracing discharges and possible polluters by satellite monitoring;
- Monitoring situations where there is the threat of large-scale accidental pollution, and in support of response activities following a spill.

³¹ Directive 2005/35/EC, as amended by Directive 2009/123/EC, 'on ship-source pollution and on the introduction of penalties including criminal penalties for pollution offences'

The near real time³² delivery of images to users remains an essential characteristic of the service appreciated by the Member States. The next steps scheduled for 2014 are:

- The renewal of service contracts;
- ▶ Concluding contracts for using other satellite sensors (radar and optical) to complement the existing network of satellites in case of new opportunities and within the limit of the allocated budget for this task.

The CleanSeaNet service uses images delivered by polar orbiting SAR satellites: the Canadian Space Agency's RADARSAT-2, and, since 2012, the Italian Space Agency's COSMO-SkyMed constellation. The purchase and processing of optical satellite images was started as a CleanSeaNet service during 2013 and will continue in 2014, both as a feature of the regular CleanSeaNet service, as well as an available source of information for integrated services which may require this type of data. Cooperation with the European Space Agency (ESA) will continue during 2014 to define CleanSeaNet requirements for the Sentinel-1 mission and to integrate its services as soon as Sentinel-1 becomes operational.

The Copernicus programme, formerly known as Global Monitoring for Environment and Security (GMES), has established a pre-operational ocean monitoring and forecasting service through the MyOcean project. MyOcean describes the state of the oceans and may supply some oceanographic information for CleanSeaNet and EMSA's maritime services. The CleanSeaNet services were contracted in 2010 for a maximum of four years. In 2014 it will be necessary to set up the next generation of service contracts. This will provide a good opportunity to further improve and simplify the services provided under these contracts, based on the experience gained under the existing framework. It will also allow operational use of the newly integrated satellites in the processing chains of the contracted service providers.

Ways of enhancing the efficiency of the law enforcement chain in addressing illegal pollution will be further explored during 2014, such as channelling relevant information – with CleanSeaNet as a possible first element of the chain – on suspected polluters to responsible authorities in the next port of call. Following the online publication of the document Addressing illegal discharges in the marine environment, issued in 2013, the Agency will continue to organise meetings with relevant enforcement authorities of the Member States to promote and discuss a common approach when dealing with enforcement and implementation of Directive 2005/35/EC, as amended.

³² Data which are received through satellite or electronic communication and data for which initial processing is necessary, will always be subject to a small delay. Near Real Time implies that there is no significant delay. Analysed images and related information products from the CleanSeaNet services are available within 30 minutes of the satellite passing overhead (depending on image size).

Management Plan 2014

As the revision of the Founding Regulation has extended EMSA's tasks to include prevention of and response to marine pollution caused by oil and gas installations, the existing CleanSeaNet service can be made available to authorities with responsibilities in these areas. The satellite images currently acquired based on the monitoring requirements of Member States for national waters frequently capture areas where oil and gas platforms are located. However, as no additional resources have been provided to the Agency for this purpose, it is not envisaged that the current coverage will be extended.

The CleanSeaNet User Group, composed of user representatives from coastal States, will continue to meet in 2014 to share operational experiences related to the service, to make recommendations for improvements and to identify best practices. The User Group can assist in evaluating the new services and providing active feedback. Feedback from the User Group ensures that the service continues to be aligned with the operational needs of coastal States. Specific training for duty officers and experts from coastal States will also be provided.

5.3 COOPERATION, COORDINATION AND INFORMATION RELATING TO POLLUTION PREPAREDNESS AND RESPONSE

5.3.1 CONSULTATIVE TECHNICAL GROUP MARINE POLLUTION PREPAREDNESS AND RESPONSE

EMSA provides a platform for the exchange of information among Member State experts through convening the Consultative Technical Group for Marine Pollution Preparedness and Response (CTG MPPR). In 2014, the Agency will continue to support the work of the group across a range of technical and operational issues, as defined in its Rolling Work Programme (e.g. workshops, reports, studies and training sessions).



Topics to be addressed in 2014 may include, for example:

- ▶ The work of the Technical Correspondence Group on Dispersants, which was established in 2012, and will continue in 2014. Following the implementation of its first objective in 2013, the Group is expected to address the topic of dispersant testing protocols in Europe.
- ▶ The establishment of a working group to address the development of EU-wide Occupational Health and Safety Guidelines for Marine Pollution Response Operations, to be undertaken jointly by the European Agency for Safety and Health at Work (EU OSHA) and EMSA.
- ▶ A dedicated workshop addressing 'Oil Response in Ice Conditions'.

Furthermore, following the extension of EMSA's mandate in the field of pollution preparedness and response to pollution from oil and gas installations, EMSA will propose to amend the mandate of the CTG MPPR.

5.3.2. EU STATES CLAIMS MANAGEMENT GUIDELINES

As the cost of marine pollution response and clean-up are high, national authorities are usually anxious to recover all costs incurred. The need for and benefit of pooling and sharing claims handling experiences and the establishment of uniformity of claim management procedures and tariffs has been widely accepted among Member States. The "EU States Claims Management Guidelines", first developed by the Claims Management Working Group in 2010, were updated in 2012.

A number of Member States have been using the guidelines with respect to actual incidents. Claims Management will remain a standing item on the CTG MPPR agenda and Rolling Work Programme. In 2014, EMSA will continue to provide the secretariat for the working group, which will meet with the objective to develop further actions related to claims management, subject to CTG MPPR endorsement. It is foreseen that a workshop on Claims Management will also be held.

5.3.3. COOPERATION WITH REGIONAL AGREEMENTS AND THE INTERNATIONAL MARITIME ORGANIZATION

At the regional level, the role of and contribution by the Regional Agreements and their associated fora in this field complements activities of the Agency in supporting Member States. The Agency, as part of the European Union delegation, will continue, where appropriate, to provide technical support to the Commission during relevant meetings (e.g. HELCOM Response, OTSOPA, etc.). Other expected actions include supporting and participating in any operational activities held under the umbrella of the Regional Agreements. The Agency will continue chairing the annual Inter-Secretariat meetings between Regional Agreement Secretariats, the Commission and EMSA, in view of exchanging information and best-practices on issues of common interest.

With respect to international for a, e.g. the IMO's OPRC-HNS Technical Group, support may be provided to the Commission as appropriate.

The Agency will continue to maintain the regular update of the inventory of marine pollution at-sea response policies and resources available at Member State level in Europe. This update will be performed via the Common Emergency Communication and Information System (CECIS) managed by the European Commission.

5.3.4. MAR-ICE NETWORK AND MARINE CHEMICAL INFORMATION SHEETS

The MAR-ICE Network (Marine Intervention in Chemical Emergencies) was established by EMSA in collaboration with the European Chemical Industry Council (CEFIC), and the Centre de Documentation de Recherche et d'expérimentation sur les pollutions accidentelles des Eaux (Cedre) in 2008 and will continue to be available in 2014. MAR-ICE is an information service, based on a network of chemical experts, for intervention in marine chemical emergencies. It provides remote information and advice about the characteristics and intrinsic properties of chemical substances involved in maritime incidents to EU Member States, coastal EFTA/EEA Contracting Parties, coastal EU Candidate/Acceding Countries and EMSA. To date, the service has been used on a number of occasions by coastal States during HNS spills and pollution response drills.

Based on the positive evaluation of the MAR-ICE service in 2013, in 2014 EMSA will prepare the necessary steps to continue the service beyond 2014. This could include the provision of more detailed incident related information in case of serious accidents as well as training sessions on the activation procedure of the service.

In 2013 EMSA explored the possibilities of extending the service and establishing an expert group to provide technical advice at the site of the incident as well as incorporating other relevant organisations in the Network. This was not supported by the majority of the organisations and will therefore not be set up in 2014.

Complementing MAR-ICE, the development of the MAR-CIS software tool (MARine Chemical Information Sheets) will continue in 2014. MAR-CIS is EMSA's computer based tool containing detailed datasheets, focussing on substances frequently transported by ships in European waters. The datasheets provide concise information relevant to chemical spill response at sea. MAR-CIS is to be used as a first source of information following the initial release of a chemical, or the threat thereof. At the end of 2013, datasheets for 140 substances had been completed and entered into the MAR-CIS database. These will be made available to requesters through the MAR-ICE Network from 2014.



A CD ROM with the DUET software was distributed to Member States in December 2013.

5.4 DISPERSANT USE EVALUATION TOOL

Within the framework of its mandate, the Agency will continue developing and disseminating technical and scientific documents and information "tools", contributing to the improvement of knowledge in the field of marine pollution preparedness and response.

Following the signature of Framework Contract in late 2012, EMSA will upgrade its Dispersant Use Evaluation Tool (DUET). DUET contains a 3-dimensional software model that can simulate oil spills and the use of dispersants. It can be used to compare the fate and trajectories of oil spills with and without the use of dispersants. Furthermore DUET contains EMSA's Manual on the Applicability of Oil Spill Dispersants and other informative documents on oil spill dispersants.

5.5 ASSISTANCE TO THIRD COUNTRIES SHARING A REGIONAL SEA BASIN WITH THE UNION IN CASE OF MARINE POLLUTION CAUSED BY SHIPS OR BY OIL AND GAS INSTALLATIONS

Following the revision of the Founding Regulation, the pollution response services managed by the Agency (CleanSeaNet, the Network of Stand-by Oil Spill Response Vessels and new response means such as dispersants and equipment set) can be made available to top-up the response capacity of non-EU countries, under conditions that are analogous to those applied to Member States, and taking into account any regional, sub-regional or bilateral arrangements. Large spills in the waters of neighbouring countries around the Baltic, Black and Mediterranean Seas could easily impact the coastlines and/or water quality of EU Member States which share the same sea area.


A first priority will be to raise awareness, with the support of the SAFEMED III programme, of these services, in the respective countries and to provide appropriate training to officials of the relevant non-EU States in their use. This would include, for example, training in the use of the CleanSeaNet service and support to establish similar mobilisation procedures for vessels to those that are in place for EU Member States.

An extension of the CleanSeaNet service and the oil recovery vessel services to neighbouring countries sharing sea basins with EU Member States will require several steps. Certain aspects, such as liability implications and contractual arrangements, will be implemented in 2014.

However, as stated in Chapter 1, the Agency will have no funds for these operational trainings and assistance in 2014. Therefore alternative funding needs to be identified. This might include funding from relevant European initiatives, such as the SAFEMED III Project, the Union Civil Protection Mechanism and the Commission's European Neighbourhood and Partnership Instrument (ENPI) Programmes for the Prevention Preparedness and Response (PPRD) to Natural and Man-Made Disasters.

Chapter 6

The Agency's administrative structure and its horizontal tasks





Three Administrative Board meetings will be held in 2014.

6.1 MANAGEMENT TEAM

The Agency is managed by its Executive Director. His duties and powers are defined in the revised Founding Regulation and include:

- ▶ Preparing the annual work programme, the detailed plan (Action Plan) for the Agency's pollution preparedness and response activities and related implementation;
- Preparing the multi-annual strategy;
- Preparing the multi-annual staff policy plan;
- ▶ Entering into administrative arrangements with other bodies working in the Agency's field of activities provided that the Administrative Board does not object;
- ▶ Organising an effective monitoring system in order to be able to compare the Agency's achievements with its objectives and tasks;
- Preparing the annual report;
- ▶ Deciding to carry out the visits and inspections;
- ▶ Drawing up estimates of the Agency's revenue and expenditure, and implementing the Agency's budget;
- Acting as Appointing Authority for EMSA staff;
- ▶ Setting-up internal administrative instructions to ensure the functioning of the Agency;
- ▶ Reporting as appropriate to the European Parliament and the Council.

The Executive Director is directly supported by three Heads of Department, a policy advisor, the accounting officer and an internal audit capability.

Currently, the Agency has nine units, organised in three departments:

- ► Department A: Corporate Services (Human Resources; Legal and Financial Affairs; Operations Support)
- ► Department B: Safety and Standards (Visits and Inspections; Ship Safety; Marine Environment & Port State Control)
- ► Department C: Operations (Pollution Response Services; Vessel Traffic & Reporting Services; Satellite Based Monitoring Services)

The Heads of Department support the Executive Director in managing and coordinating the day-to-day activities of their respective Departments, as well as in the management of the Agency as a whole.

The Executive Director, the Heads of Department and the Heads of Unit meet on a regular basis to monitor progress of the ongoing activities and projects through dedicated tools, and to discuss any outstanding issue of an administrative or technical nature.

In 2014 EMSA will continue to actively participate in the EU Agencies networks which meet regularly to discuss issues of common interest. Such networks include Heads of the EU Agencies, Heads of Administration as well as more

specific networks in areas such as human resources, legal affairs, procurement, accounting, performance development, communication, ICT, in which EMSA services actively participate.

In 2014 the Agency will continue working on performance monitoring and will concentrate efforts on the best possible use of existing resources and efficiency gains.

The Administrative Board, where representatives from all EU Member States, Iceland, Norway, Commission and Industry sit, plays a key role in planning and monitoring the Agency's activities, through the adoption of fundamental documents such as the multi-annual staff policy plan, the preliminary work programme, establishment plan and draft budget, the annual report, the final work programme and budget. In 2014 three meetings of the Administrative Board will take place.

6.2 INTERNAL CONTROL SYSTEM

Since the start of its activities, and in pace with the growth of the Agency, EMSA has progressively developed and implemented a series of internal measures to ensure that its activities are subject to control and to provide reasonable assurance to management of the achievement of the Agency's objectives.

The Agency's Internal Audit Capability provides assurance and consulting services to help improve the operations of the Agency. He is further responsible for giving independent and objective opinions on the adequacy and reliability of internal control systems in place on the basis of minimum standards set out by the Administrative Board, and for making recommendations with the aim to improve the economy, efficiency and effectiveness of the Agency's activities. The existing internal control measures help to ensure that EMSA's operational activities are effective and efficient while also certifying that all legal and regulatory requirements are met, that financial and management reporting is reliable and that assets and information are safeguarded. Examples of measures already in place are: implementation of organisational structures; development of several staff policies and operational procedures; provision of training in various areas; setting of clear objectives





Mr Götz, EMCDDA Director, Mr Schulz, President of the European Parliament, Mr Costa, Mayor of Lisbon, and Mr Mylly, EMSA Executive Director unveil the Praça Europa plaque on 20 June 2013.

and monitoring them through well-developed management reporting and monitoring tools including performance indicators.

Taken together, these measures constitute the internal control system of the Agency.

The Agency's Internal Control Coordinator, in close cooperation with the Internal Audit Capability, ensures that the Agency's management assesses the effectiveness of the Agency's internal control system on an annual basis. For 2014, priority will be on business continuity.

6.3 HUMAN RESOURCES

In the light of the revision of the Staff Regulations and the Conditions of Employment of Other Servants, efforts will focus on adapting the current implementing provisions to the new rules. Implementing rules, procedures and policies will be developed and adopted accordingly.

A high priority will also be given to internal mobility, staff development and staff redeployment policies in order to enhance the efficiency and flexibility of staff, to address the new priorities and to absorb staff reductions whilst maintaining service and output levels.

Work to further streamline and automatize human resource management processes in order to achieve efficiency gains will proceed.

The Agency's programmes for national experts (professional training) and recent graduates (traineeships) will continue to offer opportunities to become acquainted with the tasks of the Agency.

6.4 LEGAL AND FINANCIAL AFFAIRS, FACILITIES AND LOGISTICS

The Agency administers its budget under the provisions of its Financial Regulation which is based on a Framework Financial Regulation applicable to all EU Agencies. The principles and standards of public finance management are implemented by the Agency. It is annually audited by the European Court of Auditors.

The legal and financial affairs unit is continuously improving and updating its manuals, templates and checklists in order to improve efficiency and assist operational units. Measures to simplify and streamline administrative and financial procedures in order to further improve efficiency and cost effectiveness will continue to be pursued.

Training for all financial actors will continue in order to ensure utmost quality in finance and contract management, as well as in the field of procurement.

In the field of Facilities and Logistics, in addition to the continuous maintenance of the office building and provision of internal services, measures to further increase the energy efficiency of the EMSA headquarters building will be pursued.

6.5 OPERATIONS SUPPORT (ICT)

With EMSA's Maritime Applications all hosted in house, the ICT focus continues to shift from start-up and migration challenges to operational/security challenges and striving for continual improvements in performance and quality and continual reductions in ICT support costs. The overall task in 2014 will be to ensure efficient, reliable, stable and secure operations with the smooth releases of application/infrastructure enhancements, new applications and pilots, in line with EMSA's continuously evolving ICT landscape.


EMSA has become a major ICT hosting centre for European and global maritime applications. It runs production, pre-production, training and test environments for about 15 maritime applications and operates, maintains and continually enhances a portfolio of data centres, maritime applications, maritime databases, the package of processes and systems to operate the 24/7 Maritime Support Services, and the associated hardware, backup, communications and security systems to demanding 24/7 Service Level Agreements. In 2014, retendering of the housing of EMSA's business continuity data centre will be required and this may require the full migration of this data centre to a new location or perhaps to the 'cloud'. In addition, further consolidation and enhancement of the EMSA primary data centre/ ICT infrastructure will be needed as the number of users of EMSA's Maritime Applications continues to increase, as well as the size and complexity of each application and related databases.


In the area of IT Service Management, the process harmonisation and efficiency improvement activities will be extended to include Continual Service Improvement.

In the area of IT Security Management, EMSA is in the front-line of the escalating 'cyber war' currently being fought between Governments and Agencies on one side and an array of hacker and criminal organisations on the other, who seek not only to penetrate systems and steal data, but increasingly to penetrate systems with malicious intent to damage systems, data and reputations.

Focus in 2014 will be further extension and consolidation of EMSA's Intrusion Detection and Prevention systems to reach an optimum balance between the security threats and potential damage to EMSA systems and reputation and the cost to EMSA and the inconvenience to users of the security countermeasures. In addition, further extension and consolidation of Change Management processes and Software Configuration Management systems will be needed to increase control, stability and quality of the Maritime Applications, while trying to reduce Maintenance and Operations costs. Last, but not least, profiling and performance monitoring/optimisation will be needed to improve application performance and increase end-user experience/ satisfaction while reducing an application's infrastructure 'footprint' and related costs.







Newly released publications share potential benefits of EMSA's maritime services.

EMSA will also work on solutions to share and exchange documents more efficiently and in a secured fashion with the Commission.

While EMSA spends the majority of its ICT budget on its Maritime Applications and related hosting systems, it also provides advanced ICT services to its staff to increase their efficiency and effectiveness – both while in the office and on missions. Although EMSA is currently very close to 'up-to-date' with the Microsoft product suite, using Exchange 2010, Windows Server2012, Windows 7 and Office 2010, that product suite is continually evolving and 2014 will bring pilots – and possible rollouts – of Office 2013 and Windows 8. Considering the current vision of mobility in ICT, EMSA is currently evaluating Smartphone and tablets solutions, which may be implemented in 2014, balancing the functionalities (e.g. remote access to files & applications) together with information and ICT security. The challenge, as always, will be to keep increasing user efficiency by leveraging latest technology, while controlling ICT stability and complexity within the increasing constraints of ICT staff and financial budgets.

6.6 COMMUNICATION, PROTOCOL AND EVENTS SUPPORT

EMSA will continue to engage with its external stakeholders through several communication channels. First and foremost, EMSA will use the website as the main point of reference for up-to-date information on the Agency's mission, its areas of action and its latest publications. The focus for the website in 2014 will be centred on content development and intuitive design.

EMSA will continue to participate in targeted maritime-related public events, at times in cooperation with other EU bodies and agencies. In coordination with the Commission services, EMSA will keep the public and media regularly informed of the latest developments in its operational services, as well as provide information on progress and findings related to maritime safety. Meetings with the European maritime press corps may take place to present and raise awareness of the work of the Agency. In this respect, in 2014, the Agency may invite specialised journalists on board EMSA's oil spill response vessels while they are carrying out drills and/or exercises. EMSA will also seek to actively engage with local maritime stakeholders where considered appropriate.

Ongoing core activities in the field of information and communication include the publication of annual/periodical documents such as the Agency's work programme, the annual report, the monthly newsletter and topical leaflets. The layout of these publications is prepared in house, thereby providing increased flexibility and cost benefits.

In order to ensure a consistent, time and cost efficient approach to the Agency's publications, EMSA will unveil a new corporate identity in 2014. In addition to this new development, EMSA will be putting in place a new communication strategy for the 2014-2020 period whose aim it will be to build up effective communication practices.

Besides the traditional printed material, the number of audiovisual productions available through the EMSA website will be further developed in order to ensure consistent and up-to-date information concerning the Agency.

Emphasis will also be on the Agency's intranet, which now has 240 potential users, as a critical channel for internal communication. Following the developments launched in 2012, the intranet will be exploited further in 2014 to become a key vector for all types of internal communication.

Maritime safety experts and other interested parties will continue to attend training sessions, workshops and other meetings at EMSA headquarters. It is expected that these activities will build on the contribution already made to maritime safety by exchanging best practices. The events team of the Agency will continue to ensure the smooth and efficient organisation of such meetings.

Support to the Agency and its staff in the field of privileges and immunities will continue on the basis of the Protocol between the Government of the Portuguese Republic and the European Maritime Safety Agency covering the relations between the Agency and Portugal (Seat Agreement), which lays down the rights, privileges and immunities of the Agency and its staff.

6.7 COOPERATION WITH OTHER AGENCIES AND BODIES

Cooperation with other Agencies and bodies is one of the tools used by the Agency to avoid duplication of work and foster synergies in its relevant fields of activity. The working relationships developed by the Agency with different bodies at technical level confirm that EMSA is considered a useful and reliable partner.

In most cases the final objective of these cooperation arrangements is to improve the quality of services offered by the Agency to the Member States and the Commission, within the limits of its mandate.

Various arrangements established by the Agency relate also to exchange of information and data, relevant in the field of maritime safety, maritime surveillance, prevention of pollution from ships, and pollution preparedness, detection and response.

In certain cases cooperation with other Agencies aims to rationalise the use of administrative resources. In 2014, cooperation with the EMCDDA and EFCA will be further enhanced.

The table overleaf lists the main arrangements with other agencies and bodies.

MAIN AGREEMENTS AND DECISIONS					
PARTIES INVOLVED	TYPE OF ARRANGEMENT	DATE	CONTENTS		
Arrangements related to implementation activities					
EMSA – Equasis Supervisory Committee	Decision	19/06/2008	As from 1 January 2009 EMSA manages the Equasis system.		
EMSA-France	Various agreements	27/02/2009	Ministère de l'écologie, du développement et de l'aménagement durable. Direction des affaires maritimes – EQUASIS – IT services		
EMSA-DG ELARG	Contribution Agreement	26/10/20011	Preparatory measures for the participation of candidate and potencial candidate countries in EMSA's work		
EMSA-DG DEVCO	Grant contract	20/12/2012	Contract for the implementation of the SAFEMED III project which aims to provide different forms of technical assistance to ten ENP countries around the Mediterranean Basin		
Arrangements related to operational	activities				
EMSA – DG MOVE	Delegation agreement	31/08/2012	Defines the conditions for the implementation of action 3.1, entitled "Evolution of SafeSeaNet (SSN)", of the Integrated Maritime Policy (IMP) work programme 2011 and 2012. The project assesses the potential of SSN to support the development of the CISE, other user communities, the single window for port reporting formalities and possible data exchange between EU systems.		
EMSA – other LRIT Data Centres National Data Centres: Argentina, Brazil, China, India, Iran, Panama, Russia, South Korea, Turkey, Ukraine, United States Regional Data Centres: Pacific Companies representing Data Centres: CLS, FULCRUM, Pole Star	Contract concerning the provision of and payment for LRIT information	Various dates according to participating third country	Agreement between EMSA and ESA to cooperate concerning the development and operational use of space-based systems, data and techniques in support of maritime activities, such as maritime safety, security, surveillance, and combating ship source pollution, and concerning the support to the implementation of European Union policies related to these fields.		
EMSA – ESA (European Space Agency)	Agreement	02/07/2010	Agreement between EMSA and ESA to cooperate concerning the development and operational use of space-based systems, data and techniques in support of maritime activities, such as maritime safety, security, surveillance, and combating ship source pollution, and concerning the support to the implementation of European Union policies related to these fields.		
EMSA – Danish Maritime Authority	Service level Agreement	21/03/2011	Hosting, maintenance and operation of the HELCOM and the North Sea regional AIS Regional Servers and their connection with SafeSeaNet.		
EMSA – Italian Coast Guard	Service level Agreement	21/03/2011	Hosting, maintenance and operation of the Mediterranean Regional Server and its connection with SafeSeaNet.		
EMSA – IMSO (International Satellite Organization)	Services Agreement	27/05/2009	Sets out the rights of IMSO to audit, review and ensure EMSA's observance of the obligations in relation to LRIT within the legal framework established by IMO.		
EMSA – CEDRE (Centre de documentation, de recherche et d'expérimentations sur les pollutions accidentelles des eaux) – CEFIC (European Chemical Industry Council)	Memorandum of Understanding	17/10/2008 (amended 2011, including extension of service until 17/10/2014)	Establishment of EMSA "M-ICE service" for HNS marine pollution emergencies.		

MAIN AGREEMENTS AND DECISIONS				
PARTIES INVOLVED	TYPE OF ARRANGEMENT	DATE	CONTENTS	
EMSA – IALA (International Association of Marine Aids to Navigation and Lighthouse Authorities)	Decision by the IALA Council	1/6/2008 (effective on)	Associate Membership.	
EMSA – Interspill (UK Spill, NOSCA, SYCOPOL, SRGH, IPIECA)	Agreement	16/11/2007 (signature of EMSA) 19/2/2008 (last signature)	Agreement between the European Oil Spill industry trade associations, IPIECA and EMSA to hold the Interspill series of Conferences and Exhibitions.	
EMSA – Paris MoU (Paris Memorandum of Understanding on Port State Control)	Agreement	30/01/2016 16/09/2010	Agreement on updating SafeSeaNet with Information on Banned Vessels / Agreement on EMSA as technical database manager for THETIS.	
EMSA – EUNAVFOR	Technical Agreement	20/03/2011	MarSurv service	
EMSA – Finnish Meteorological Institute	Memorandum of Understanding	21/03/2012	Provision by the FMI of emission estimates (CO2, CO, SOX, NOX, PM) using their proprietary Ship Traffic Emissions Assessment Model (STEAM) for the EU sea area in 2011	
EMSA – Swedish Meteorological Institute	Cooperation Agreement	21/06/2013	Mutual support in oil spill modelling	
EMSA – EFCA (European Fisheries Control Agency)	Service Level Agreement	17/12/2012	MARSURV-3 Monitoring Services	
EMSA – FRONTEX	Service Level Agreement	30/04/2013	Provision of services for the implementation of the 'Application of surveillance tools to border surveillance concept of operations (CONOPS)' within EUROSUR	
EMSA – JRC/IPSC (Joint Research Centre - Institute for the Protection and Security of the Citizen)	Service Level Agreement	08/11/2010	Hosting, Maintenance and Improvement of EMCIP (European Marine Casualty Information Platform)	
Arrangements related to administrative	ve/corporate activitie	es		
EMSA – CDT (Translation Centre of the EU)	Service Agreement	03/09/2013	Translation service for official EMSA documents	
EMSA – EASA (European Aviation Safety Organisation)	Service Level Agreement	20/05/2008	Non-exclusive licensing for access, use and modification of the EASA Electronic Human Resources Application	
EMSA – EFCA (European Fisheries Control Agency)	Service Level Agreement	17/06/2008	EMSA will provide services of the Internal Auditor to the EFCA. Per calendar year a total of +/- 60 days of service is foreseen.	
EMSA and various Commission services: DG BUDG,DG EPSO, EAS, DIGIT, DG HR, PMO	Various administrative and services agreements	Various dates according to the DG and type of agreement	Provision of services or support linked to the Agency's corporate services such as staff training, recruitment procedures, central financial and accounting system ABAC, etc.	
EMSA-PORTUGAL	Various agreements	01/05/2009	APL – Administração do Porto de Lisboa – lease agreement Fábrica Nacional de Moneda y Timbre Centro Nacional de Medicina no Trabalho – Annual check-up for EMSA staff members	
EMSA-EMCDDA (European Monitoring Centre for Drugs and Drug Addiction)	Administrative agreement	19/03/2009	Agreement between EMCDDA and EMSA on the management of the Ribeira das Naus premises	
EDA (European Defence Agency)	Service Level Agreement	06/01/2011	Agreement for the use of E-recruitment application for the Transfer of Rights of staff between EU Agencies	
EMSA-DG COMM	MoU – Administrative agreement	04/01/2012	Workplace of Temporary Agent at the EU Representation in London	

European Maritime Safety Agency Activity Plan 2014



Activity Plan 2014

ACTIVITY PLAN 2014

This section provides an overview of the activities planned for 2014.

Each entry covers a distinct activity and states the planned input, the objectives and the outcome of the activity. The aim is to provide a clear outline, per activity, of the planned output and the associated human and financial resource allocations.³³

Performance indicators and annual targets are also set for all external products and services provided by the Agency. Pilot projects, projects under development and internal activities are not included in this exercise.

³³ The planned financial resources per activity (Commitment and Payment Appropriations) include the expected revenue for EQUASIS and the IMP project indicated as p.m. in the budget 2014. Expected "project financed" resources for SAFEMED III and FRONTEX SLA have also been provided in the relevant Activity Tables (2.1 for Frontex SLA and 4.8 for SAFEMED III).

2.1 EU VESSEL TRAFFIC MONITORING*

Financial and Human Resources	Input	Objectives
Commitment appropriations in EUR	7,630,770	Assistance to the Commission for the monitoring of implementation of Directive 2002/59/EC as amended.
Payment appropriations in EUR	7,802,660	 Maintaining SafeSeaNet V.2 fully operational, including the Geographical Interface and interface with THETIS, and all Member States fulfilling reporting obligations of Directive 2002/59/EC as amended.
Staff	24 AD, 10 AST, 3 SNE, 3 CA	3. Development of the Integrated Maritime Data Environment, which includes inter alia integrated ship position information, a common interface and common user management, a satellite-AIS data processing centre and new
Project Financed by Frontex under the	1 CA	value added services.
	tex under the SURV 2 SLA 100,000 EUR (CA and PA) expected to cover fixed costs; additional appropriations could be made available by	4. At least two workshops and two trainings for SafeSeaNet users.
WARSON Z SEA		5. Support to the Commission and the Member States (through the eMs and the associated sub-groups) for the implementation of Directive 2010/65/EC on reporting formalities (functional and technical specifications for the national single windows and the exchange between Member States).
	Frontex to request specific services under the SLA	6. Support to the Commission and the Member States in finalising the technical specifications of SSN V.3 (modifications required by Directive 2010/65/EU for the exchange of the information through the central SafeSeaNet).
		7. Implement and test SSN V.3 modifications of the central SafeSeaNet application.
* This section covers SafeS	eaNet, IMDatE, Maritime	8 Development for ungrade of the application agreed with Member States

Surveillance, cooperation with Frontex, Satellite AIS and Blue Belt.

- 8. Development for upgrade of the application agreed with Member States and the Commission, in particular in relation to Incident Reports.
- 9. Development of the "vessel database" pilot project giving users the possibility to access the database in a request/response mode.
- 10. Continue the implementation of the action "evolution of SafeSeaNet" of the Integrated Maritime Policy (or otherwise the so-called IMP demonstrator).
- 11. Assistance to the Commission, in drafting the Impact Assessment support study for the revision of Directive 2002/59/EC establishing a Community vessel traffic monitoring and information system.
- 12. Support the Commission in the further definition and implementation of the Blue Belt concept and the establishment of the eManifest.
- 13. Reception, storage and distribution of satellite AIS data.
- 14. Technical pilot projects and services related to maritime surveillance (e.g. MarSurv, EUROSUR).
- 15. Provide initial operations and image related data for the Agency's maritime surveillance activities.
- 16. IMDATE platform operational.

Outcome

SafeSeaNet is fully operational, covering the whole EU coastline and providing information as defined in Directive 2002/59/EC as amended. The information in the system covers four key areas: 1) ship position (e.g. AIS, LRIT, MRS); 2) ship pre-arrival, arrival and departure information (e.g. estimated time of arrival, actual time of arrival and departure, persons on board); 3) cargo (for vessel carrying dangerous or polluting goods); and 4) any accident or incident posing a potential hazard to shipping, threat to maritime safety, the safety of individuals or the environment.

This information system assists search and rescue bodies, pollution response centres and vessel traffic services in accessing information on the cargo (dangerous or polluting goods), and by providing information on the relevant incidents/accidents affecting ships navigating in EU waters. It facilitates port logistics and provides overall information on vessel traffic to public authorities, representing a fundamental tool to assist in vessel tracking, including information on possible incidents/accidents of ships as well as hazardous or polluting goods along the EU coastline.

The Agency will operate and maintain the central SafeSeaNet application. In parallel, in cooperation with the Commission and the Member States, it will complete the technical specifications necessary for the Member States to start their technical implementations for the National Single Window (as required by the Directive 2010/65/EU) and the exchange of relevant information through the central SafeSeaNet. Member States and EMSA shall complete their technical developments by 1 June 2015.

Progress on the Integrated Maritime Data Environment (IMDatE) will facilitate improved data integration (the exchange of data between information systems) and data fusion (combining data from different sources).

Activity Plan 2014

Key Performance Indicators (2.1)		
	percentage per year availability of central SSN system	99
SafeSeaNet system	hours maximum continuous downtime of central SSN system	
operational	reports per year (AIS)	1800 million
	notifications per year (Port +, Incident reports, MRS)	3.5 million
SafeSeaNet system reporting performance	percentage of Member States' requests to SSN delivered on time according to SSN system requirements	99
SafeSeaNet client satisfaction	number of requests for information to SSN	3.5 million
IMDatE platform availability	percentage per year availability of IMDatE platform	95
MarSurv availability	percentage per year availability of MarSurv services (EU NAVFOR, EFCA)	95

2.2 EU LRIT COOPERATIVE DATA CENTRE AND LRIT IDE

Financial and Human Resources	Input	Objectives
Commitment appropriations in EUR	3,283,233	 Continued operations and on-going maintenance of both systems at EMSA. Upgrading of the ship database.
Payment appropriations in EUR	3,561,507	 Support to Member States. Quality of the service maintained. Preparation for integration of LRIT data with other data streams.
Staff	8 AD, 7 AST	3. Treparation for integration of EAT data with other data streams.

Outcome

The Agency will deliver, as part of its operational service, LRIT information to EU Member States and requesting third parties in accordance with the amended SOLAS Convention, Chapter V. The system will allow the tracking of ships directed to EU ports, ships flying the EU flag as well as ships moving along EU coasts.

In addition, the Agency will operate the IDE providing data exchange between all LRIT DCs in accordance with IMO requirements.

Key Performance Indicators (2.2)			Target 2014
	System	percentage per month availability	99
ATA	operational	hours maximum continuous downtime	12
EU LRIT DATA CENTRE	EU DC reporting performance	percentage position reports delivered according to IMO requirement (periodic reports: 15 min; polls: 30 min)	99
EU	Web user interface	percentage per year of availability to users	95
IDE	System operational	percentage per year availability of LRIT IDE	99
LRIT		hours maximum continuous downtime of LRIT IDE	12

2.3 THETIS

Financial and Human Resources	Input	Objectives
Commitment appropriations in EUR	1,890,055	Database 'New Information System' (THETIS): operational and under continuous enhancement to meet new requirements.
Payment appropriations in EUR	1,886,718	 Interface with SafeSeaNet: operational. Cooperation with Paris MoU and Member States to supervise, verify and validate the operation and further enhancement of the system.
Staff	5 AD, 1 AST, 1 SNE	4. Training to Member States of the Paris MoU.

Outcome

The Agency operates the Port State Control information system in line with Directive 2009/16/EC, 1999/35/EC and the Paris MoU text, introducing a new inspection regime supported by a new information system. Operations are supported technically and operationally by a helpdesk. Data import from external systems such as the databases of the Recognised Organisations in accordance with Regulation 391/2009/EC is ensured.

Key Performance Indicators (2.3)		
Sustan aparational	percentage per year availability	96
System operational	hours maximum continuous downtime	6
	average time in working hours for feedback on requests for user support	3
Helpdesk Service	average time in working hours for feedback on requests from the public and other unregistered users	4
Links with third party systems	percentage availability for data imports at the THETIS side	90

2.4 MARITIME SUPPORT SERVICES

Financial and Human Resources	Input	Objectives
Commitment appropriations in EUR	1,809,098	Availability of the Maritime Support Services 24/7 (helpdesk, application monitoring and first level incident management, and contact point in case of emergencies).
Payment appropriations in EUR	1,813,878	Permanent data quality improvement and compliance with vessel and incident reporting requirements in SafeSeaNet, LRIT and CleanSeaNet.
Staff	8 AD, 3 AST, 3 SNE	Support operation of vessel traffic monitoring and maritime surveillance pilot projects.

Outcome

Users of EMSA's vessel traffic monitoring and maritime monitoring systems (SafeSeaNet, LRIT and CleanSeaNet) and pollution response capacities (stand-by oil spill response vessels, satellite images and expertise) benefit from timely and appropriate helpdesk and monitoring services.

Key Performance Indicators (2.4)		Target 2014
Maritime Support	average time in hours for feedback or resolution of issues relating to emergencies, incidents in maritime applications or urgent helpdesk requests	<2
Services available 24/7	average time in hours for feedback or resolution of issues relating to non-urgent help- desk requests or scheduled interventions	<8

3.1 CLASSIFICATION SOCIETIES

Financial and Human Resources	Input
Commitment appropriations in EUR	2,012,875
Payment appropriations in EUR	2,012,875
Staff	10 AD, 2 AST, 2 SNE

- 1. On behalf of the Commission, 18-22 inspections of Recognised Organisations, both offices and visits to ships.
- 2. Upon request of the Commission, initial inspections of classification societies following any new request for EU recognition.
- 3. Upon request of the Commission, provide technical assistance in the assessment of the implementation of Article 10.1 of Regulation (EC) No 391/2009, as well as in the follow-up of the assessment of the Quality Assessment and Certification Entity set up by the Recognised Organisations in accordance with Regulation (EC) No 391/2009
- 4. Support to the Commission in the implementation of Regulation (EC) No 391/2009 and Directive 2009/15/EC, including end-ofcycle inspection reports to assist in the preparation and follow-up of the assessment of Recognised Organisations.

Outcome

Objectives

Based on the reports submitted by the Agency, the Commission should be able to make the relevant assessment and as a result take policy decisions and/or request corrective measures of Recognised Organisations or Member States authorising them, in order to improve the overall quality of the certification work undertaken by those companies.

Key Performance Indicators (3.1)		Target 2014
lana estima	number of all types of inspection per year ³⁴	18-22
Inspections	percentage of planned inspections completed	100
Reports	number of reports per year	18
Findings	number of findings ³⁵	n/a
= 1 () .	number of reports per year	4-6
End-of-cycle reports	percentage of planned reports completed	100

 $^{^{34}}$ Visits to ships and initial inspections following new recognition requests are included in this figure

³⁵ This is not an indicator of the Agency's performance. The evolution of this indicator over time is intended to generate a picture of the performance of the inspected entities and of the need for the particular type of inspection.

3.2 STCW

Input	Input	Objectives
Commitment appropriations in EUR	1,466,855	 5 inspections of third countries. 2-3 visits to Member States.
Payment appropriations in EUR	1,471,355	3. Maintain the STCW Information System.
Staff	7 AD, 1 AST, 1 SNE, 1 CA	

Outcome

Based on the reports submitted by the Agency, the Commission should be able to take policy decisions and/or request corrective measures of third countries or Member States, in order to improve the overall quality of seafarers and the correctness of their certification in line with the STCW Convention or Directive 2008/106/EC respectively.

Key Performance Indicators (3.2)		Target 2014
Inspections	number of inspections and visits per year	7-8
and visits	percentage of planned inspections and visits completed	100
Reports	number of reports per year	7-8
STCW Information System	percentage per year availability	95
Findings	number of findings³6	n/a

³⁶ This is not an indicator of the Agency's performance. The evolution of this indicator over time is intended to generate a picture of the performance of the inspected entities and of the need for the particular type of inspection.

3.3 IMPLEMENTATION OF PSC DIRECTIVE

Input	Input	Objectives
Commitment appropriations in EUR	331,776	 3-5 visits to Member States. 1 visit to an EFTA/EEA State.
Payment appropriations in EUR	331,776	 Desktop analysis of implementation of Directive 2009/16/EC at the request of the Commission
Staff ³⁷	2 AD	

Outcome

Provide information to the Commission on the implementation of the PSC Directive 2009/16/EC by Member States, enabling the Commission to assess Member States' compliance with the legislation and undertake actions where necessary. This information will be provided to the EFTA Surveillance Authority in respect of the visits to Norway and Iceland. The desktop analysis will provide an early indication of the level of implementation among the Member States.

Key Performance Indicators (3.3)		Target 2014
VP 11	number of visits per year	4-6
Visits	percentage of planned visits completed	100
Reports	eports number of reports per year	
Findings number of findings ³⁸		n/a

 $^{^{37}}$ Staff are also involved in the implementation tasks as described in Chapter 3.1 (Port State Control).

³⁸ This is not an indicator of the Agency's performance. The evolution of this indicator over time is intended to generate a picture of the performance of the inspected entities and of the need for the particular type of inspection.

3.4 MARITIME SECURITY

Input	Input
Commitment appropriations in EUR	583,115
Payment appropriations in EUR	583,115
Staff	3 AD, 1 AST

Objectives

- 1. Upon request of the Commission, provide assistance for inspections of Member States' national security systems.
- Upon request of the EFTA Surveillance Authority, provide assistance for inspections of Norway and Iceland

Outcome

Provide the Commission and the EFTA Surveillance Authority with objective, reliable and comparable information on the outcome of the inspections, to enable them to evaluate the effectiveness of existing measures and to take appropriate action in relation to the Member States' implementation of the relevant maritime security legislation.

Key Performance Indicators (3.4)		Target 2014	
Lancation.	number of inspections per year		
Inspections	percentage of planned inspections completed	100	
Reports	number of reports per year	15-2040	
Number of findings	number of findings ⁴¹	n/a	

³⁹ This figure is the number of missions expected to be undertaken by the Agency, during which one or more individual maritime security inspections will be carried out.

 $^{^{40}}$ More than one report may be prepared by the Agency following an inspection mission, for example if more than one Member State is inspected.

⁴¹ This is not an indicator of the Agency's performance. The evolution of this indicator over time is intended to generate a picture of the performance of the inspected entities and of the need for the particular type of inspection.

3.5 MONITORING IMPLEMENTATION OF EU MARITIME LEGISLATION

Input	Input
Commitment appropriations in EUR	1,025,341
Payment appropriations in EUR	1,025,341
Staff	5 AD, 2 AST

1. 2-3 visits to EU Member States focusing on Directive 98/41/EC on the registration of persons sailing on board passenger ships.

- 2. 1 visit to an EFTA State (Norway) focusing primarily on Directive 98/41/EC on the registration of persons sailing on board passenger ships.
- 6 additional VTMIS visits to EU Member States concerning issues not addressed in the visits already undertaken.
- 4. 2 visits to EU Member States to monitor the implementation of the MED mechanisms.
- 5 visits to EU Member States to monitor the implementation of Directive 2009/18/EC on the investigation of accidents in the maritime transport sector.
- 6. Upon request of the Commission, assistance to verify the implementation of any other EU legislative acts in the field of maritime safety or ship-sourced pollution.

Outcome

Objectives

Provide advice to enable the Commission and the EFTA Surveillance Authority to assess and verify the implementation of EU maritime legislation. The overall objective is to assess and improve the level of maritime safety and the prevention of pollution by ships in the EU.

Key Performance Indicators (3.5)		Target 2014
V. C. C.	number of visits per year	16-17
Visits	percentage of planned visits completed	100
Reports	number of reports per year	16-17
Number of findings	number of findings ⁴²	n/a

⁴² This is not an indicator of the Agency's performance. The evolution of this indicator over time is intended to generate a picture of the performance of the inspected entities and of the need for the particular type of inspection.

3.6 HORIZONTAL ANALYSIS & RESEARCH

Input	Input	Objectives
Commitment appropriations in EUR	291,776	Carry out 2-3 Ho indications of po
Payment appropriations in EUR	291,776	2. Support the Cor including follow-follow-up action
Staff	2 AD	practice, possil 3. Conduct analys

- Horizontal Analyses and report to the Commission with oossible improvement actions.
- ommission in its assessment of the results of the visits v-up with Member States and, when required, in any wider n (e.g. consultations with Member States, workshops on best ole changes to Union law, etc.).
- ses of research projects to assist the Commission, upon request, with preparatory work for updating/developing legislation.

Outcome

Provide advice to enable the Commission and the EFTA Surveillance Authority to assess and verify the implementation of EU maritime legislation. The overall objective is to assess and improve the level of maritime safety and the prevention of pollution by ships in the EU.

Key Performance Indicators (3.6)		Target 2014
Analyses on the basis of	number of horizontal analyses per year	2-3
full or partial visit and inspection cycles	percentage of planned analyses completed	100

4.1 PORT STATE CONTROL

Financial and Human Resources	Input	Objectives
Commitment appropriations in EUR	1,277,099	Management Control Office
Payment appropriations in EUR	1,292,099	 Management Keeping up-to performance.
Staff	4 AD, 1 SNE	4. Providing stat

- 1. Management and enhancement of harmonised training tools for Port State Control Officers.
- 2. Management and elaboration of 'RuleCheck'.
- Keeping up-to-date the publication of banned vessels and company performance.
- 4. Providing statistics upon request.
- Supporting the Commission in the implementation of Directive 2009/16/EC on Port State Control
- 6. Participation in all technical meetings and working groups of the Paris MoU, and certain policy meetings, on behalf of the Commission.

Outcome

The Agency is contributing to the setting-up of the Port State Control system in line with Directive 2009/16/EC, introducing a new inspection regime based upon a new information system.

The Agency is working towards harmonising Port State Control in and by Member States, by developing and organising common training and common PSC tools. This will contribute to a more harmonized level of PSC in the European Union, establishing a more unified level of maritime safety.

Key Performance Indicato		
RuleCheck user response	number of system errors per year	<10

4.2 ACCIDENT INVESTIGATION

Input	Input	
Commitment appropriations in EUR	963,162	
Payment appropriations in EUR	963,162	
Staff	3 AD, 1 AST, 1 SNE	

Objectives

- 1. Supporting the Commission in the implementation of Directive 2009/18/EC
- 2. Providing the Secretariat of the Permanent Co-operation Framework, as foreseen by Regulation (EU) No 651/2011.
- 3. Running and enhancing the Marine Casualty Information Platform (EMCIP).
- 4. Checking EMCIP data quality through acceptance procedure.
- 5. Providing operational support, if requested by the relevant Member States in investigations related to serious or very serious maritime accidents (provided that there is no conflict of interest).
- 6. Analysing individual accident investigation reports with a view to identifying lessons to be learnt at EU level.
- Starting the development of abstract data analysis resulting from casualty investigations and proposing to the Commission appropriate Safety Recommendations.
- Compiling an annual overview of marine casualties and incidents on the basis of data provided by the Member States, in accordance with Article 17 of Directive 2009/18/EC.

Outcome

Activities are aimed at further developing the accident investigation capabilities of Member States and the ability to collect and compare investigation data at EU level.

Key Performance Indicators (4.2)		Target 2014
EMCIP meetings	number of meetings per year	1
Accident Database	number of occurrences notified in EMCIP during the year	3500 ⁴³
PCF meetings	number of meetings per year	1

 $^{^{}m 43}$ This target is based on experience of the previous years and is not a measure of the performance of the Agency.

4.3 TECHNICAL ASSISTANCE (TRAINING AND COOPERATION)*

Input	Input	Objectives
Commitment appropriations in EUR	952,463	Up to 14 training sessions for Member States on the range of topics covered by
Payment appropriations in EUR	952,463	 Up to 6 sessions for training/technical assistance for officials from Croatia⁴, Turkey and the Western Balkans related to EU-legislation and EMSA activities.
Staff	2 AD, 1 AST, 2 SNE, 1 CA	

Outcome

To promote best practices between EU Member States and increase knowledge and awareness of solutions found, benefiting maritime safety, ship security and prevention of and response to marine pollution by ships.

To support the process of approximation to EU maritime safety acquis for candidate and potential candidates.

Key Performance Indicators (4.3)		Target 2014
Training for Member States	number of MS training sessions per year	14
	number of MS experts attending per year	290
Training for accession countries	number of AC training sessions per year	6
	number of AC experts attending per year	80
Client Satisfaction	ent Satisfaction result of customer survey	

⁴⁴ Croatia will continue to be provided with technical assistance under the current IPA contribution agreement until September 2014.

4.4 MARINE EQUIPMENT AND SHIP SAFETY STANDARDS

Input	Input	Objectives
Commitment appropriations in EUR	1,550,215	1. Monitoring of the work at IMO in the field of Maritime Safety Standards and technical support to the Commission.
Payment appropriations	1,545,715	Technical support regarding RoPax ship stability, ISM code and Goal Based Standards developments.
in EUR		3. Assistance for the revision of Directive 98/18/EC on safety rules and standards for passenger ships.
Staff	7 AD	Assistance to the update of the technical annexes of the Marine Equipment Directive (yearly basis) and to the revision of the Directive.
		5. Examination of submissions under article 13 of the Marine Equipment Directive.
		6. Upgrade of the MARED database.
		7. Management of the alert system foreseen by the MRA signed between EU and USA.

Outcome

The Agency contributes to the safety of ships and marine equipment at European level by closely monitoring the standards development. It also ensures the functioning of the internal market by assessing safety problems and/or market distortions.

Key Performance India	Key Performance Indicators (4.4)	
MARED Database	percentage per year availability of MARED DB	97

4.5 MARITIME INFORMATION, EQUASIS AND STATISTICS

Input	Input	Objectives
Commitment appropriations in EUR ⁴⁵	1,354,416	Management of Equasis. Publishing the sixth annual statistical report on the world merchant fleet in
Payment appropriations in EUR	1,350,416	Equasis.3. Production of statistical products (regular or ad hoc), as well as analyses, services and publications, for internal and external use, as appropriate.
Staff	2 AD, 1 AST, 1 SNE, 1 CA	4. Enhancement of the MARINFO database through a new framework contract for data services entering into force from 1 January 2012.
		5. Supporting projects related to calculation of air emissions from ships based on AIS data.

Outcome

Reliable and compatible data support the Agency's tasks in preparing and making use of up-to-date and validated information on maritime safety.

Key Performance Indicators (4.5)		Target 2014
Availability of the system	percentage per year availability of Equasis	99.5
Users	number of users per month	30 000
Contributors number of contributing members		8

⁴⁵ The budgetary figures include forecasted revenue from Equasis entered in 2014 budget as p.m.: EUR 448,000 are included in commitment appropriations and in payment appropriations as expected contribution from the States Parties to the Equasis Memorandum.

4.6 PREVENTION OF POLLUTION BY SHIPS

Input	Input
Commitment appropriations in EUR	1,084,874
Payment appropriations in EUR	1,084,874
Staff	6 AD, 1 SNE

Objectives

- 1. Port reception facilities:
- Preparing reports for the Commission on various technical aspects of Directive 2000/59/EC.
- Assisting the Commission and the Member States in matters related to, and impacting upon, the implementation of Directive 2000/59/EC
- Analysing international instruments aiming to clarify legal and technical aspects for the delivery and reception of ship-generated waste and cargo residues, including a close monitoring of on-going discussions at IMO and other international fora (e.g. ISO standards on port reception facilities and on the segregation of waste on board ships).

2. Greenhouse gases:

- Providing technical assistance to the Commission in the field of air emissions, following the adoption of the revised MARPOL Annex VI.
- Providing technical assistance to the Commission on the Proposal for a Regulation on the monitoring, reporting and verification of carbon dioxide emissions from maritime transport
- Providing technical assistance to the Commission in reviewing and assessing various voluntary and mandatory technical and market-based measures to reduce greenhouse gases from ships, depending on the regulatory choices made at international or EU level.
- Providing assistance to the Commission in following the international developments, notably in relation to the Energy Efficiency Design Index and its extension to additional ship types.

3. Air Emissions:

- Providing technical assistance to the Commission and the Member States in the implementation of Directive 2012/33/EU amending Council Directive 1999/32/EC as regards the sulphur content of marine fuels, including a number of actions such as development of guidance manuals for control, sampling and analysis, reporting, emission monitoring and enforcement measures including penalties.
- Providing technical assistance to the Commission and Member States on the development of alternative fuelling (LNG) and abatement technologies (scrubber) as required by directive 2012/33/EU amending Council Directive 1999/32/EC as regards the sulphur content of marine fuels
- Providing assistance to the Commission on the implementation of the Staff Paper "Pollutant mission reduction from maritime transport and the Sustainable Waterborne Transport Toolbox" accompanying the Commission proposal amending Directive 1999/32/EC on the use of low sulphur marine fuels and for the operation of the European Sustainable Shipping Forum (ESSF) and its sub-groups.

4. Ship recycling:

- Contribute to the work of the Commission on the implementation of the EU regulation on ship recycling.
- Assisting the Commission with negotiations at the IMO regarding the development of relevant guidelines and other international developments.

5. Ballast water:

- Contributing to the implementation of the IMO Convention by following and contributing to the development on various issues, notably sampling for compliance and risk assessment, ensuring consistency between regional approaches in Europe and helping Member States ratify the Convention.

4.6 PREVENTION OF POLLUTION BY SHIPS CONT

Objectives

- 6. Anti-fouling systems:
- Providing technical assistance to the Commission and the Member States, as appropriate.
- 7. Other:
- Monitoring and advice on international and EU developments related to other environmental issues.

Outcome

The Agency's expertise in matters related to environmental protection assists the Commission and Member States to better tackle a variety of ship-sourced pollution and emission problems, with regard to implementation as well as new legal developments.

4.7 LIABILITY AND COMPENSATION

Input	Input	Objectives
Commitment appropriations in EUR	150,888	Support the Commission and Member States in matters regarding maritime liability and compensation.
Payment appropriations in EUR	150,888	Increase knowledge on the implementation and effects of international conventions and relevant EU legal instruments in this field, including the Directive on ship-source pollution.
Staff	1 AD	

Outcome

Through its activities the Agency contributes to a better understanding of the regulatory system regarding maritime liability and compensation and better implementation of EU rules in this field.

4.8 SAFEMED III

Input	Input	Objectives
Project Financed by DG	2 CA	 Up to 5 technical meetings per year (Seminars, workshops, training sessions)
DEVCO	EUR 904,781 (CA & PA)	Implementation of SAFEMED III project (timeframe: 2013-2015). Up to 4 activities per year (Studies, technical support, etc.).

Outcome

Through the implementation of the project the Agency contributes to achieving an improved level of quality of the Beneficiary countries maritime administrations in the field of maritime safety, security and prevention of marine pollution as well as preparedness and response.

Key Performance Indicators (4.8)		Target 2014
	number of training sessions per year	5
Implementation	number of activities per year	4
SAFEMED III Project	number of ENP experts attending per year	50
	result of customer survey	positive

5.1 NETWORK OF STAND-BY OIL SPILL RESPONSE VESSELS

Input	Input	Objectives
Commitment appropriations in EUR	17,966,396	1. Re-tendering the lots of the Northern Black Sea, Atlantic and North Sea for the expiring and not renewable stand-by oil spill response service contracts in 2014 and 2015.
Payment appropriations in EUR	18,043,459	 Managing the stand-by service contracts including supervision of vessel and equipment performance as well as crew capability for oil pollution response.
Staff	12 AD, 4 AST, 1 SNE, 1 CA	 Organising the participation of EMSA contracted oil spill response vessels in regional and/or national at-sea response exercises.
		4. Providing expertise to Member States or the Commission in case of an incident.
		5. Implementing improvement projects to upgrade the pollution response capacity of the Network.

Outcome

The Network of Stand-by Oil Spill Response Vessels offers a European tier of pollution response resources to top-up the response capacities of EU Member States when protecting their coastlines from marine pollution.

Key Performance Indicators (5.1)		Target 2014
	number of fully equipped vessels	18
Anti-pollution stand-by vessel network	geographical coverage	All regional sea basins of Member States
New vessels pre-fitting	number of newly contracted vessels pre-fitted	4
	number of drills per year	68
Drills and exercises	number of operational exercises per year	10
	number of notification exercises per year	10
Response to requests	mobilisation time in hours	24

5.2 CLEANSEANET AND ILLEGAL DISCHARGES

Input	Input	Objectives
Commitment appropriations in EUR	4,573,716	1. Provide regular b
Payment appropriations in EUR	4,768,716	2. Provide accident
Staff	6 AD, 1 AST	Enhance informat

- Provide CleanSeaNet satellite images and alerts to EU Member States on a regular basis for the monitoring of seas and detection of illegal discharges and polluting vessels.
- 2. Provide assistance to EU Member States and the Commission in case of accidental spills.
- 3. Enhance the CleanSeaNet service with models and oceanographic information.
- 4. Provide training to EU Member States on CleanSeaNet.
- 5. Organise meetings of the EMSA CleanSeaNet User Group.
- 6. Develop activities with enforcement authorities to stimulate an effective follow-up to CleanSeaNet detections

Outcome

The Agency provides a satellite image based service to support coastal States and the Commission in their efforts 1) to identify, trace and track illegal discharges and polluters, 2) to respond to large scale marine pollution incidents through monitoring, and 3) in support of additional maritime monitoring projects as requested. The CleanSeaNet service provides a sustainable basis upon which users can extend their activities targeting illegal discharges in European waters.

Key Performance Indicators (5.2)		Target 2014
Satellite images	number of images ordered and analysed per year	2000
Assistance for accidental spills	percentage response rate to assistance requests	100
CSN-DC operational	percentage per year availability of CSN	97.5

5.3 COOPERATION, COORDINATION AND INFORMATION RELATING TO POLLUTION PREPAREDNESS AND RESPONSE

Input	Input	Objectives
Commitment appropriations in EUR	1,125,148	Coordinating CTG MPPR meeting/workshops/EMPOLLEX and implementing the CTG MPPR Rolling Work Programme.
Payment appropriations	1,104,148	Developing and updating marine pollution preparedness and response related information, studies, reports and inventories.
in EUR		3. Maintain the network of specialised chemical experts (MAR-ICE Network).
Staff	4 AD, 1 SNE	4. Develop datasheets of chemical substances for marine pollution response.
		5. Supporting activities of Regional Agreements, the IMO and other relevant bodies/organisations where appropriate.
		 Implementation of the activities related to the Action Plan for marine pollution from oil and gas installations as approved by the Administrative Board.

Outcome

Activities of the Agency in this field are aimed at supporting the preparedness structures and response capabilities of Member States with regard to marine pollution incidents, as well as at disseminating best practice and exchanging information between Member States, the Regional Agreements, the IMO and other relevant international bodies.

The Agency aims to disclose as much relevant information as possible regarding chemicals and their treatment in the marine environment in order to assist Member States dealing with spills involving hazardous and noxious substances.

Key Perf	ormance Indicators (5.3)		Target 2014
tion, ation ation	Coordination of the CTG MPPR	Number of CTG MPPR meetings and workshops	4
Cooperation, coordination & information	Development of studies/reports	Number of studies/reports/decision support tools	2
_	Response to requests	percentage of responses within 2 hrs	>75
VS rtiona port	for assistance to MAR-ICE	percentage of responses within 4 hrs	<25
HNS operational support	Developing datasheets	number of datasheets produced	50

6.1, 6.2, 6.3 AND 6.4 OVERHEAD/HORIZONTAL TASKS

	Input
Management Team/ Bureau of the Executive Director ⁴⁵	12 AD, 8 AST, 2 CA
Human Resources	2 AD, 5 AST, 6 CA
Legal and Financial Affairs, Facilities and Logistics	5 AD, 3 AST, 7 CA
Operations Support (ICT):	2 AD, 9 AST, 2 CA

⁴⁵ This number includes the Executive Director and his staff, Heads of Department and their staff, Heads of Horizontal Units as well as the data protection, audit and accountancy functions.

Objectives

Management team

- Work programme, including staff and budget planning.
- Action Plan for Pollution Preparedness and Response
- 5 year Strategy implementation.
- Annual report and accounts.
- Multi Annual Staff Policy Plan.
- Preparation of meetings of the Administrative Board, decisions, minutes.
 - Regular monitoring of on-going projects.

Human resources

- Management of the establishment plan (new recruits, turnover, etc.).
- Management of staff related budget.
- Implementation of rights and obligations of EMSA staff members.
- Implementation of Staff Development Policy.
- Improvement and updating of e-HR tools.
- Implementation and improvement of existing HR policies related to career development.
- Preparation of Implementing Rules to the Staff Regulations.
- Implementation of the National Experts on Professional Training programme and traineeship policy.
- Reimbursement of Missions.

Legal and financial affairs, Facilities and Logistics

- Verification of commitment and payments files.
- Organising and executing transfers.
- Budget follow-up.
- Providing budget overviews.
- Advising on and verifying contracts and procurement procedures.
- Providing legal advice to the Executive Director and the units.
- Managing facilities and support services of the Agency.

Operations support (ICT)

- Maintaining and enhancing a state-of-the-art Data Centre to host maritime applications.
- Providing advanced business continuity and ICT security services.
- Providing 24/7 ICT Operations for hosting of maritime applications.
- Providing technical expertise to support operational maritime applications.
- Providing technical support to the development and rollout of new maritime applications and major upgrades to existing ones.
- Providing Horizontal ICT Service Platforms for Maritime Applications
- Providing solutions to share and exchange documents more efficiently and in a secured fashion with the Commission.
- Providing EMSA's Corporate Services Platforms (email, EDMS, file & print, etc.)
- Providing advanced ICT desktop and mobile services to staff.

Outcome

The functions mentioned should further structure and facilitate the working practices and projects of the Agency to enable staff with the allocated resources to work towards meeting the objectives in an efficient and cost-effective manner in line with the Financial and Staff Regulations.

Key Performance Indic	Target 2014		
	execution rate establishment plan	as along as possible to 100%	
Establishment plan	(percentage of occupied posts against the Commission's 2018 proposal)	as close as possible to 100% (multi-annual target)	
Budget	execution rate commitment appropriations	as close as possible to 100%	
	execution rate payment appropriations	as close as possible to 100%	

6.5 EXTERNAL COMMUNICATION, PROTOCOL AND EVENTS SUPPORT

Input	Input	Objectives
Commitment appropriations in EUR	1,585,204	Preparing regular publications and completing/updating brochures and leaflets including the new EMSA general brochure in all EU languages.
Payment appropriations in EUR	1,585,204	 Improving internal communication tools such as intranet Creating/updating electronic information tools (e.g. website and videos). Launching a new visual identity for EMSA.
Staff	4 AD, 4 AST, 6 CA	5. Presenting at meetings, exhibitions and conferences.6. Implementation of the Protocol Agreement and Privileges.
		7. Supporting the organisation of events/meetings in the Agency.

Outcome

Activities should aim at giving public and interested parties objective, reliable and easily understandable information with regard to the Agency's work (Regulation (EC) No 1406/2002, Art. 4.2).

Key Performance Indicators (6.5)		Target 2014	
Publications	number of publications/leaflets/brochures produced per year	14	
Fire	number of meetings/workshops organised by EMSA per year	40	
Events number of participants at EMSA meetings/workshops per year			



European Maritime Safety Agency Annexes to Work Programme 2014



ANNEX A: ACTIVITY BASED BUDGETING OVERVIEWS

A.1 BUDGET 2014

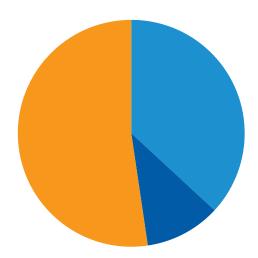
EUR 52.9 million

Commitment Appropriations 2014 - Titles I, II & III

Operational Activities (incl. Antipollution) 52%

Staff and Administration 37%

Facilities 11%



A.2 USE OF RESOURCES BY GROUP OF ACTIVITIES

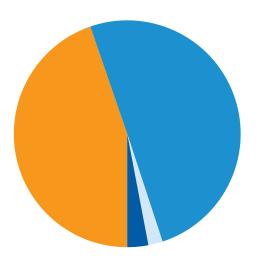
Use of resources by group of activities Commitment Appropriations

Maritime Safety 50%

Pollution Response 45%

Information, Communication, Protocol and Events 3%

Pollution Prevention 2%



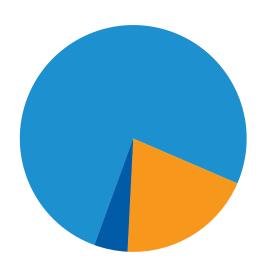
A.3 ANTI-POLLUTION MEASURES

Anti Pollution Measures
Commitment Appropriations 2014

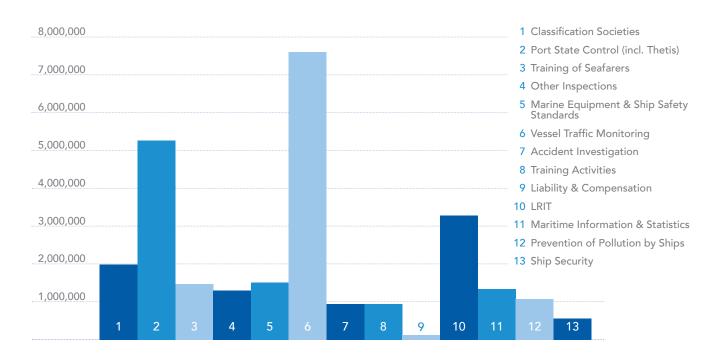
Stand-by Oil Recovery Vessel Network 76%

CleanSeaNet and illegal discharges 19%

HNS Operational Support 5%

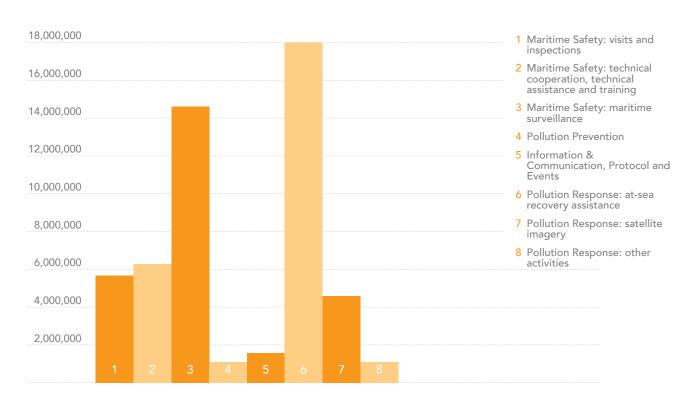


A.4 OPERATIONAL ACTIVITIES IN THE FIELD OF MARITIME SAFETY AND PREVENTION OF POLLUTION BY SHIPS Commitment appropriations 2014



A.5 TOTAL COSTS BY GROUP OF ACTIVITIES

Commitment appropriatons 2014



ANNEX B: BUDGET 2014

REVENUE

TITLE	HEADING	2014 (October 2013)		2013 (Second Amended Budget June 2013)		COMMENTS
2		COMMITMENT APPROPRIATIONS	PAYMENT APPROPRIATIONS	COMMITMENT APPROPRIATIONS	PAYMENT APPROPRIATIONS	
2.0	Subsidy from EU incl. EFTA contribution	51,979,475	52,238,145	57,400,496.00	53,617,108.00	Regulation (EC) No 1406/2002
2.0	EC Funds for candidate, potential and ENP countries	p.m.²	p.m.²	904,781 ²	904,781 ²	EC Funds for candidate, potential candidate countries and European Neighbourhood policy countries, including SAFEMED III Project
2.0	EC Funds for Integrated Maritime Policy Project	p.m. ³	p.m. ³	p.m	p.m	Evolution and development of Safe- SeaNet/IMDatE in support of CISE and Single Window
2.0	EU Funds for SLA FRONTEX	p.m ⁴	p.m ⁴	p.m ⁴	p.m ⁴	EU funds for provision of services under the relevant SLA with FRONTEX.
2.0	Subtotal ¹	51,979,475	52,238,145	58,305,277.00	54,521,889.00	
2.1	LRIT	300,000	300,000	250,000.00	250,000.00	Possible income from LRIT services
2.1	EQUASIS	p.m. ⁵	p.m. ⁵	208,000.00	208,000.00	Income from EQUASIS Member States' fees.
9	Miscellaneous revenue	131,000	131,000	35,038.74	35,038.74	Other income
	TOTAL REVENUE	52,410,475	52,669,145	58,798,315.74	55,014,927.74	

EXPENDITURE

1	STAFF	COMMITMENT APPROPRIATIONS	PAYMENT APPROPRIATIONS	COMMITMENT APPROPRIATIONS	PAYMENT APPROPRIATIONS	
1.1	Staff in active employment	19,747,000	19,747,000	19,576,650.00	19,576,650.00	Remuneration of Permanent, Temporary and Contract Agents; Allowances seconded national experts.
1.2	Expenditure related to recruitment	275,000	275,000	279,000.00	279,000.00	Expenditure involved in recruitment procedure, including travel costs of candidates, installation and daily subsistence allowances, resettlement allowances and removal costs
1.3	Administrative missions and duty travel	70,000	70,000	111,943.41	111,943.41	Costs for non-operational missions.
1.4	Socio-medical infrastructure, training	300,000	300,000	330,000.00	330,000.00	Training of staff, annual medical checks, canteen.
1.6	Social measures	445,000	445,000	425,000,00	425,000,00	Social measures: school expenses and associated costs.
1.7	Entertainment and representation	20,000	20,000	40,000.00	40,000.00	Representation expenses and miscellaneous receptions.
	TOTAL TITLE 1 (Including	20,857,000	20,857,000	20,762,593.41	20,762,593.41	
	Miscellaneous Revenue)					
2	ADMINISTRATIVE	COMMITMENT		COMMITMENT	PAYMENT	

2	ADMINISTRATIVE EXPENDITURE	COMMITMENT APPROPRIATIONS	PAYMENT APPROPRIATIONS	COMMITMENT APPROPRIATIONS	PAYMENT APPROPRIATIONS	
2.0	Rental of building and associated costs	3,277,000	3,277,000	3,302,622.26	3,302,622.26	Building rental & associated costs incl. utilities, security & cleaning services.
2.1	Data processing expenditure and associated costs	299,000	299,000	424,000.00	424,000.00	ICT hardware and software, licences, consultancies as well as maintenance.
2.2	Movable property and associated costs	68,000	68,000	88,000.00	88,000.00	Technical installations and electronic office equipment, furniture, documentation and library expenditure.
2.3	Current administrative expenditure	132,500	132,500	170,500.00	170,500.00	Office stationary and supplies, financial and legal charges and other operating expenditure.
2.4	Postal charges and telecommunications	245,000	245,000	230,000.00	230,000.00	Postal charges and telecommunication costs.
2.5	Meeting expenses	110,000	110,000	120,000.00	120,000.00	Administrative Board meetings.
	TOTAL TITLE 2	4,131,500	4,131,500	4,335,122.26	4,335,122.26	
	TOTAL TITLES 1 & 2 (06 02 02 01)	24,988,500	24,988,500	25,097,715.67	25,097,715.67	

EXPENDITURE (CONTINUED)

TITLE	HEADING	2014 (O	ctober)	2013 (Second A		COMMENTS
3	OPERATING EXPENDITURE	COMMITMENT APPROPRIATIONS	PAYMENT APPROPRIATIONS	COMMITMENT APPROPRIATIONS	PAYMENT APPROPRIATIONS	
3.0	Satellite AIS and Maritime Surveillance FRONTEX SLA	230,000 p.m	205,000 p.m	p.m	250,000.00 p.m	Satellite AIS and Maritime Surveillance Activities.
3.1	Development of databases EQUASIS Integrated Maritime Policy project	3,498,425 p.m. p.m.	3,315,795 p.m. p.m.	4,324,707.00 208,000.00 p.m	4,083,851.00 208,000.00 p.m	Set up of databases in the field of maritime safety, traffic monitoring systems (exclud- ing LRIT, including EQUASIS and IMP project), creation of computer infrastructure and development and maintenance of applications
3.2	Information and communication	80,000	80,000	80,000.00	80,000.00	Website development, publication of general reports, information and technical dossiers in paper form and internet.
3.3	Meetings	495,000	472,500	770,000.00	828,000.00	Expert meetings, conferences and workshops.
	EC Funds for candidate, potential and ENP countries	p.m.	p.m.	904,781.00	904,781.00	IPA Project and Safemed III Project
3.4	Translation expenses	150,000	150,000	200,000.00	200,000.00	Translation expenses related to operational activities.
3.5	Studies	337,550	335,050	367,292.00	336,265.00	Monitoring and evaluation of maritime safety and prevention of pollution by ships.
3.6	Mission expenses	650,000	655,000	788,256.07	798,256.07	Operational missions: visits to Member States, inspections re- lated to classification societies, STCW, Port Reception Facilities, Traffic monitoring Directive, maritime security, etc.
3.7	Training activities	700,000	700,000	790,000.00	790,000.00	Training activities for EU Member States (including Port State Control).
3.9	LRIT	1,606,000	1,841,237	1,970,000.00	2,508,004.00	EU LRIT (Long Range Identifica- tion and Tracking of ships) Data Centre, LRIT IDE & IMDatE.
	TOTAL TITLE 3 (06 02 02 02) (without Anti-Pollution and incl. LRIT services income)	7,746,975	7,754,582	10,403,036.07	10,987,157.07	
3.8	Anti-pollution measures (06 02 02 03)	19,675,000	19,926,063	23,297,564.00	18,930,055.00	Costs of chartering vessels (with their equipment) to combat large oil spills, provision of satellite imagery (CleanSeaNet), technical assistance, studies and research projects to improve pollution preparedness and response (implementation of action plan).
	TOTAL TITLE 3 (06 02 02 02 & 06 02 02 03) (incl. LRIT services income)	27,421,975	27,680,645	33,700,600.07	29,917,212.07	
	TOTAL BUDGET (incl. DG ENLARG funds & LRIT services income)	52,410,475	52,669,145	58,798,315.74	55,014,927.74	

¹EC contribution 2 € 30 000 (CA and PA) expected for IPA countries in 2013. €904 781 (CA and PA) expected for SAFEMED III in 2014 3 € 50 000 in CA and 505 000 in PA expected in 2014 4 € 86 825 (Ca and PA) expected in 2013. € 100 000 (CA and PA) expected in 2014 5 € 448 000 (CA and PA) expected in 2014

ANNEX C: INDICATIVE PROCUREMENT PLAN FOR OPERATIONAL ACTIVITIES

ACTIVITY	ABB CODE	ESTIMATED VALUE IN EURO ¹	NUMBER OF CONTRACTS ²	TENTATIVE TIMEFRAME ³
EU Vessel Traffic Monitoring ⁴	2.1	1,216,265	12	Q2-Q4
EU LRIT Data Centre	2.2	1,096,000	8	Q1-Q4
New Information System for PSC (THETIS)	2.3	433,200	5	Q1-Q3
Horizontal ICT Contracts	2.5	1,644,725	3	Q1-Q4
Classification Societies	3.1	17,000	1	Q4
STCW	3.2	25,000	1	Q2
Implementation of PSC Directives in Member States and EFTA	4.1	220,000	2	Q3-Q4
Accident investigation	4.2	200,000	1	Q4
Marine equipment and ship safety standards	4.4	408,000	3	Q4
Maritime Information, Equasis and statistics	4.5	307,184	7	Q1 & Q4
Stand-by oil recovery vessel network	5.1	15,545,000	11	Q1-Q2
CleanSeaNet and illegal discharges	5.2	3,400,000	9	Q1 & Q2 & Q4
Cooperation, coordination and information	5.3	180,000	4	Q1 & Q3
Communication, Protocol and Events & Missions support	6.5	56,000	3	Q1-Q4
TOTAL PLANNED PROCUREMENT 2013		24,748,374	70	

¹ Estimated commitments 2014.

¹ Estimated commitments 2014.
² Framework contracts, specific contracts, direct contracts, amendments, agreements or renewals, as approriate.
³ Tentative timeframe for launching new tenders OR signing specific contracts/order forms under existing framework contracts.
⁴ Covers SafeSeaNet, IMDatE, Maritime Surveillance, Satellite AIS, cooperation with Frontex and Blue Belt.

ANNEX D: ESTABLISHMENT PLAN 2014

FUNCTION	2013 AUT	HORISED	2014 AUT	HORISED	
GROUP AND GRADE	PERMANENT	TEMPORARY	PERMANENT	TEMPORARY	
AD16					
AD15		1		1	
AD14		1		1	
AD13	1	3	1	3	
AD12	1	9	1	9	
AD11		11		11	
AD10	1	17	1	17	
AD9		25		25	
AD8	1	23	1	24	
AD7		24		24	
AD6		19		20	
AD5		9		4	
TOTAL AD	4	142	4	142	
AST11					
AST10		1		1	
AST9					
AST8		1		1	
AST7		1		1	
AST6		3		5	
AST5		15		17	
AST4		20		19	
AST3		19		17	
AST2		7		3	
AST1					
TOTAL AST	0	67	0	64	
TOTAL AD + AST	4	209	4	206	
GRAND TOTAL	2.	13	210		

ANNEX E: ORGANISATION CHART

